



### Draft

#### Impervious Cover Reduction Action Plan for Marlboro Township, Monmouth County, New Jersey

Prepared for Marlboro Township by the Rutgers Cooperative Extension Water Resources Program

October 6, 2015



#### **Table of Contents**

Introduction	1
Methodology	1
Green Infrastructure Practices	
Potential Project Sites	
Conclusion	

Attachment: Climate Resilient Green Infrastructure

- a. Overview Map of the Project
- b. Green Infrastructure Sites
- c. Proposed Green Infrastructure Concepts
- d. Summary of Existing Conditions
- e. Summary of Proposed Green Infrastructure Practices

#### **Introduction**

Located in Monmouth County in central New Jersey, Marlboro Township covers approximately 30.4 square miles. Figures 1 and 2 illustrate that Marlboro Township is dominated by urban land uses. A total of 52.0% of the municipality's land use is classified as urban. Of the urban land in Marlboro Township, medium density residential is the dominant land use (Figure 3).

The New Jersey Department of Environmental Protection's (NJDEP) 2007 land use/land cover geographical information system (GIS) data layer categorizes Marlboro Township into many unique land use areas, assigning a percent impervious cover for each delineated area. These impervious cover values were used to estimate the impervious coverage for Marlboro Township. Based upon the 2007 NJDEP land use/land cover data, approximately 14.9% of Marlboro Township has impervious cover. This level of impervious cover suggests that the streams in Marlboro Township are likely impacted.<sup>1</sup>

#### **Methodology**

Marlboro Township contains portions of eight subwatersheds (Figure 4). For this impervious cover reduction action plan, projects have been identified in each of these watersheds. Initially, aerial imagery was used to identify potential project sites that contain extensive impervious cover. Field visits were then conducted at each of these potential project sites to determine if a viable option exists to reduce impervious cover or to disconnect impervious surfaces from draining directly to the local waterway or storm sewer system. During the site visit, appropriate green infrastructure practices for the site were determined. Sites that already had stormwater management practices in place were not considered.

<sup>&</sup>lt;sup>1</sup> Caraco, D., R. Claytor, P. Hinkle, H. Kwon, T. Schueler, C. Swann, S. Vysotsky, and J. Zielinski. 1998. Rapid Watershed Planning Handbook. A Comprehensive Guide for Managing Urbanizing Watersheds. Prepared by Center For Watershed Protection, Ellicott City, MD. Prepared for U.S. Environmental Protection Agency, Office of Wetlands, Oceans and Watersheds and Region V. October 1998

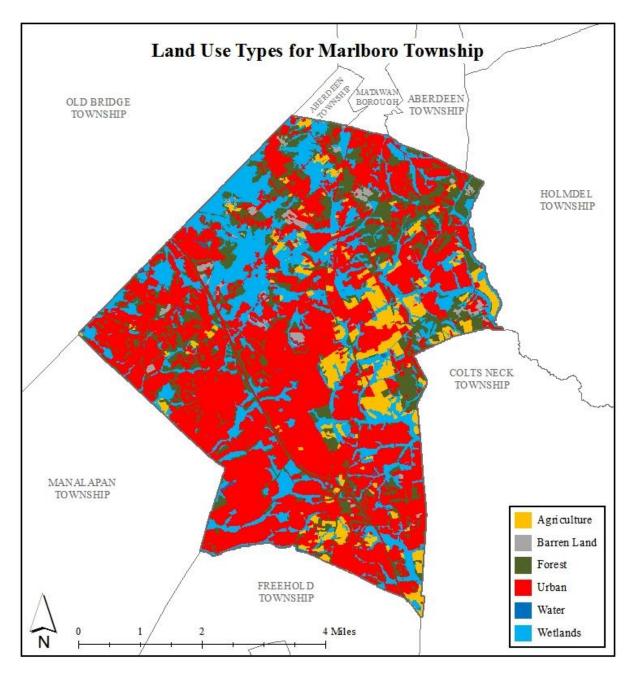


Figure 1: Map illustrating the land use in Marlboro Township

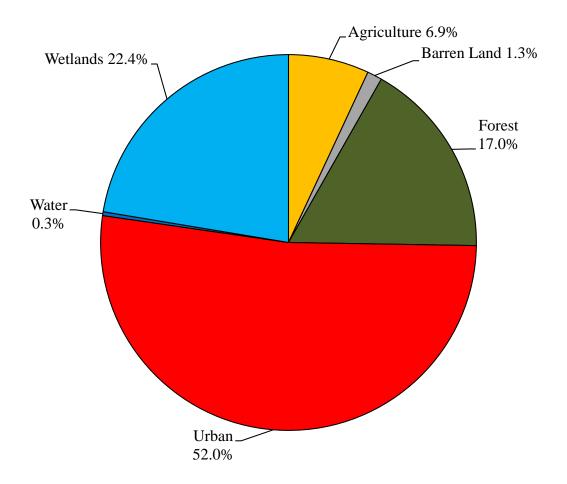


Figure 2: Pie chart illustrating the land use in Marlboro Township

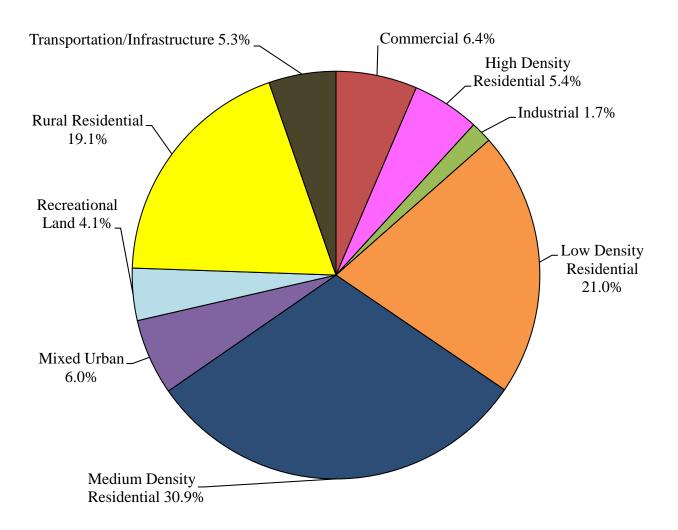


Figure 3: Pie chart illustrating the various types of urban land use in Marlboro Township

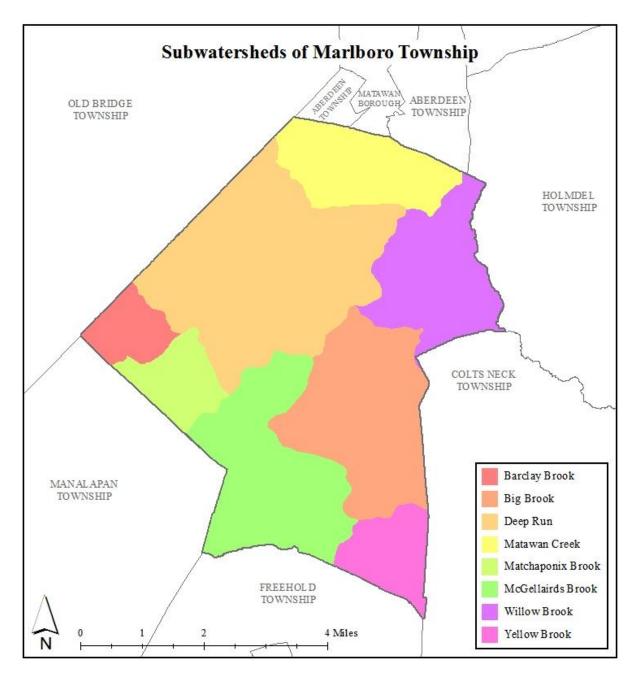


Figure 4: Map of the subwatersheds in Marlboro Township

For each potential project site, specific aerial loading coefficients for commercial land use were used to determine the annual runoff loads for total phosphorus (TP), total nitrogen (TN), and total suspended solids (TSS) from impervious surfaces (Table 1). These are the same aerial loading coefficients that NJDEP uses in developing total maximum daily loads (TMDLs) for impaired waterways of the state. The percentage of impervious cover for each site was extracted from the 2007 NJDEP land use/land cover database. For impervious areas, runoff volumes were determined for the water quality design storm (1.25 inches of rain over two-hours) and for the annual rainfall total of 44 inches.

Preliminary soil assessments were conducted for each potential project site identified in Marlboro Township using the United States Department of Agriculture Natural Resources Conservation Service Web Soil Survey, which utilizes regional and statewide soil data to predict soil types in an area. Several key soil parameters were examined (e.g., natural drainage class, saturated hydraulic conductivity of the most limiting soil layer (K<sub>sat</sub>), depth to water table, and hydrologic soil group) to evaluate the suitability of each site's soil for green infrastructure practices. In cases where multiple soil types were encountered, the key soil parameters were examined for each soil type expected at a site.

For each potential project site, drainage areas were determined for each of the green infrastructure practices proposed at the site. These green infrastructure practices were designed to manage the 2-year design storm, enabling these practices to capture 95% of the annual rainfall. Runoff volumes were calculated for each proposed green infrastructure practice. The reduction in TSS loading was calculated for each drainage area for each proposed green infrastructure practice using the aerial loading coefficients in Table 1. The maximum volume reduction in stormwater runoff for each green infrastructure practice for a storm was determined by calculating the volume of runoff captured from the 2-year design storm. For each green infrastructure practice, peak discharge reduction potential was determined through hydrologic modeling in HydroCAD. For each green infrastructure practice, a cost estimate is provided. These costs are based upon the square footage of the green infrastructure practice and the real cost of green infrastructure practice implementation in New Jersey.

Land Cover	TP load (lbs/acre/yr)	TN load (lbs/acre/yr)	TSS load (lbs/acre/yr)
High, Medium Density Residential	1.4	15	140
Low Density, Rural Residential	0.6	5	100
Commercial	2.1	22	200
Industrial	1.5	16	200
Urban, Mixed Urban, Other Urban	1.0	10	120
Agriculture	1.3	10	300
Forest, Water, Wetlands	0.1	3	40
Barrenland/Transitional Area	0.5	5	60

Table 1: Aerial Loading Coefficients<sup>2</sup>

<sup>&</sup>lt;sup>2</sup> New Jersey Department of Environmental Protection (NJDEP), Stormwater Best Management Practice Manual, 2004.

#### **Green Infrastructure Practices**

Green infrastructure is an approach to stormwater management that is cost-effective, sustainable, and environmentally friendly. Green infrastructure projects capture, filter, absorb, and reuse stormwater to maintain or mimic natural systems and to treat runoff as a resource. As a general principal, green infrastructure practices use soil and vegetation to recycle stormwater runoff through infiltration and evapotranspiration. When used as components of a stormwater management system, green infrastructure practices such as bioretention, green roofs, porous pavement, rain gardens, and vegetated swales can produce a variety of environmental benefits. In addition to effectively retaining and infiltrating rainfall, these practices can simultaneously help filter air pollutants, reduce energy demands, mitigate urban heat islands, and sequester carbon while also providing communities with aesthetic and natural resource benefits<sup>3</sup>. A wide range of green infrastructure practices have been evaluated for the potential project sites in Marlboro Township. Each practice is discussed below.

#### Disconnected downspouts

This is often referred to as simple disconnection. A downspout is simply disconnected, prevented from draining directly to the roadway or storm sewer system, and directed to discharge water to a pervious area (i.e., lawn).



#### Pervious pavements

There are several types of permeable pavement systems including porous asphalt, pervious concrete, permeable pavers, and grass pavers. These surfaces are hard and support vehicle traffic but also allow water to infiltrate through the surface. They have an underlying stone layer to store stormwater runoff and allow it to slowly seep into the ground.



<sup>&</sup>lt;sup>3</sup> United States Environmental Protection Agency (USEPA), 2013. Watershed Assessment, Tracking, and Environmental Results, New Jersey Water Quality Assessment Report. <u>http://ofmpub.epa.gov/waters10/attains\_state.control?p\_state=NJ</u>

#### Bioretention systems/rain gardens

These are landscaped features that are designed to capture, treat, and infiltrate stormwater runoff. These systems can easily be incorporated into existing landscapes, improving aesthetics and creating a wildlife habitat while managing stormwater runoff. Bioretention systems also can be used in soils that do not quickly infiltrate by incorporating an underdrain into the system.



#### Downspout planter boxes

These are wooden boxes with plants installed at the base of a downspout that provide an opportunity to beneficially reuse rooftop runoff.



#### Rainwater harvesting systems (cistern or rain barrel)

These systems capture rainwater, mainly from rooftops, in cisterns or rain barrels. The water can then be used for watering gardens, washing vehicles, or for other non-potable uses.



#### Bioswale

Bioswales are landscape features that convey stormwater from one location to another while removing pollutants and providing water an opportunity to infiltrate.



#### Stormwater planters

Stormwater planters are vegetated structures that are built into the sidewalk to intercept stormwater runoff from the roadway or sidewalk. Many of these planters are designed to allow the water to infiltrate into the ground while others are designed simply to filter the water and convey it back into the stormwater sewer system.



#### Tree filter boxes

These are pre-manufactured concrete boxes that contain a special soil mix and are planted with a tree or shrub. They filter stormwater runoff but provide little storage capacity. They are typically designed to quickly filter stormwater and then discharge it to the local sewer system.



#### **Potential Project Sites**

Attachment 1 contains information on potential project sites where green infrastructure practices could be installed. The recommended green infrastructure practice and the drainage area that the green infrastructure practice can treat are identified for each potential project site. For each practice, the recharge potential, TSS removal potential, maximum volume reduction potential per storm, and the peak reduction potential are provided. This information is also provided so that proposed development projects that cannot satisfy the New Jersey stormwater management requirements for major development can use one of the identified projects to offset a stormwater management deficit.<sup>4</sup>

<sup>&</sup>lt;sup>4</sup> New Jersey Administrative Code, N.J.A.C. 7:8, Stormwater Management, Statutory Authority: N.J.S.A. 12:5-3, 13:1D-1 et seq., 13:9A-1 et seq., 13:19-1 et seq., 40:55D-93 to 99, 58:4-1 et seq., 58:10A-1 et seq., 58:11A-1 et seq. and 58:16A-50 et seq., *Date last amended: April 19, 2010.* 

#### **Conclusion**

This impervious cover reduction action plan is meant to provide the municipality with a blueprint for implementing green infrastructure practices that will reduce the impact of stormwater runoff from impervious surfaces. These projects can be implemented by a wide variety of people such as boy scouts, girl scouts, school groups, faith-based groups, social groups, watershed groups, and other community groups.

Additionally, development projects that are in need of providing off-site compensation for stormwater impacts can use the projects in this plan as a starting point. The municipality can quickly convert this impervious cover reduction action plan into a stormwater mitigation plan and incorporate it into the municipal stormwater control ordinance.

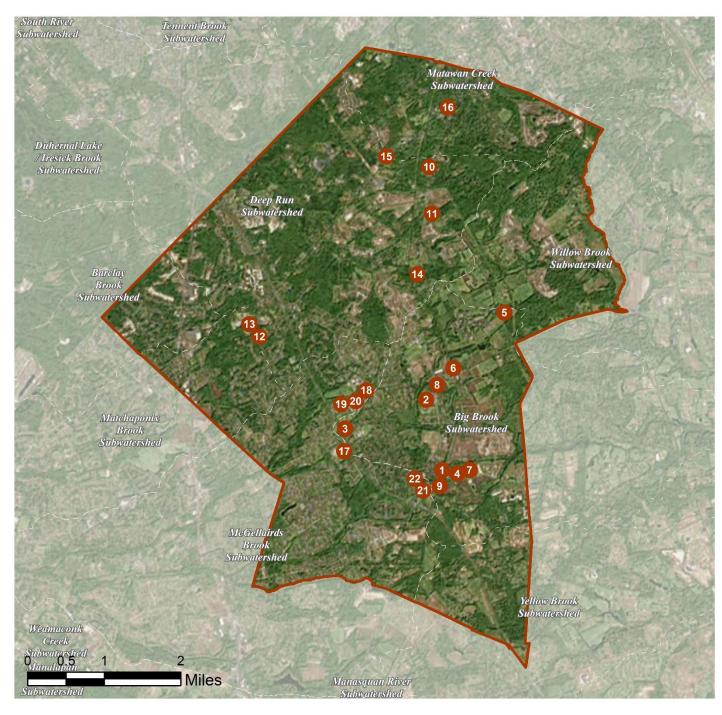
a. Overview Map of the Project



#### MARLBORO TOWNSHIP: CLIMATE RESILIENT GREEN INFRASTRUCTURE FOR THE RARITAN BASIN

b. Green Infrastructure Sites

#### MARLBORO TOWNSHIP: GREEN INFRASTRUCTURE SITES



#### SITES WITHIN THE BIG BROOK SUBWATERSHED:

1.	Gordon's Corner Water Company
2.	Marlboro High School
3.	Marlboro Jewish Center Nursery School
4.	Monmouth Worship Center
5.	New Hope Foundation: Discovery Institute
6.	Old Brick Reformed Church
7.	Overseas Chinese Mission Jireh Church
8.	Saint Gabriel Church
9.	The Goddard School
SITES	WITHIN THE DEEP RUN SUBWATERSHED:
10.	Morganville Independent Fire Company
11.	Morganville United Methodist
12.	Robertsville Bible Church
13.	Robertsville Bible Parish
14.	US Post Office: Route 79
15.	US Post Office: Tennant Rd
	WITHIN THE MATAWAN CREEK /ATERSHED:
16.	Commercial Complex
	WITHIN THE MCGELLAIRDS BROOK /ATERSHED:
17.	Congregation Ohev Shalom: Chai Building
18.	Marlboro Free Public Library
19.	Marlboro Municipal Complex & DPW
20.	Marlboro Recreation Center
21.	Solomon Schechter Day School
22.	US Post Office: Main Street Complex

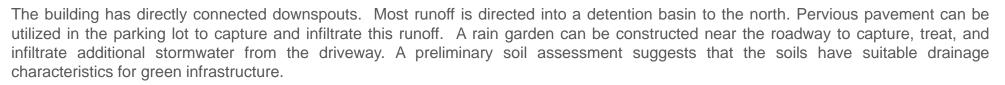
c. Proposed Green Infrastructure Concepts

# **GORDON'S CORNER WATER COMPANY**



Subwatershed:	Big Brook
Site Area:	113,346 sq. ft.
Address:	27 Vanderburg Road Marlboro, NJ 07746
Block and Lot:	Block 214.07, Lot 64.01





Impervious Cover			ting Loads f		Runoff Volume from Impervious Cover (Mgal)		
%	sq. ft.	ТР	TN	TSS	For the 1.25" Water Quality Storm	For an Annual Rainfall of 44''	
47	52,777	2.5	26.7	242.3	0.041	1.45	

<b>Recommended Green</b> <b>Infrastructure Practices</b>	Recharge Potential (Mgal/yr)	TSS Removal Potential (lbs/yr)	Maximum Volume Reduction Potential (gal/storm)	Peak Discharge Reduction Potential (cu. ft./second)	Estimated Size (sq. ft.)	Estimated Cost
Bioretention systems	0.085	14	6,455	0.24	820	\$4,100
Pervious pavements	0.450	75	34,086	1.28	2,500	\$62,500





### Gordon's Corner Water Company

- pervious pavements
  - bioretention / rain gardens
- drainage areas
- [] property line
- 2012 Aerial: NJOIT, OGIS



## MARLBORO HIGH SCHOOL



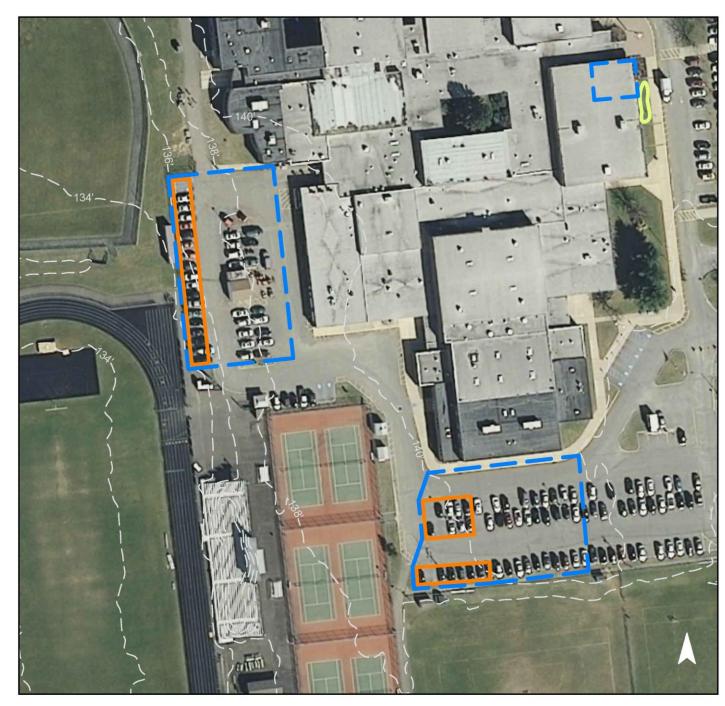
Subwatershed:	Big Brook
Site Area:	2,126,645 sq. ft.
Address:	95 N Main Street Marlboro, NJ 07746
Block and Lot:	Block 225, Lot 199



Most of the building has internal drainage, except at the front where downspouts drain onto the driveway. A rain garden can be constructed in front of the school to capture, treat, and infiltrate runoff. Pervious pavement can also be used to replace parking spaces to capture and infiltrate stormwater runoff. A preliminary soil assessment suggests that the soils have suitable drainage characteristics for green infrastructure.

Impervious Cover			sting Loads f vious Cover		Runoff Volume from Impervious Cover (Mgal)		
%	sq. ft.	ТР	TN	TSS	For the 1.25" Water Quality Storm	For an Annual Rainfall of 44''	
31	649,107	31.3	327.8	2,980.3	0.506	17.8	

<b>Recommended Green</b> <b>Infrastructure Practices</b>	Recharge Potential (Mgal/yr)	TSS Removal Potential (lbs/yr)	Maximum Volume Reduction Potential (gal/storm)	Peak Discharge Reduction Potential (cu. ft./second)	Estimated Size (sq. ft.)	Estimated Cost
Bioretention systems	0.044	7	3,359	0.13	285	\$1,425
Pervious pavements	1.118	187	84,696	3.18	6,870	\$171,750





### Marlboro High School

- pervious pavements
  - bioretention / rain gardens
- drainage areas
- [] property line
- 2012 Aerial: NJOIT, OGIS



# MARLBORO JEWISH CENTER NURSERY SCHOOL



Subwatershed:	Big Brook
Site Area:	234,220 sq. ft.
Address:	103 School Road West Marlboro, NJ 07746
Block and Lot:	Block 322, Lot 20



Most of the building has internal drainage. The front driveway drains into the roadway, and the parking lot drains into a swale near the highway. A rain garden can be installed in front of the building to treat stormwater from the driveway. Pervious pavement can replace parking spaces along the southwest edge of the parking lot to capture and infiltrate runoff. A preliminary soil assessment suggests that the soils have suitable drainage characteristics for green infrastructure.

Impervio	Impervious Cover		ting Loads f vious Cover		Runoff Volume from Impervious Cover (Mgal)		
%	sq. ft.	ТР	TN	TSS	For the 1.25" Water Quality Storm	For an Annual Rainfall of 44''	
46	108,619	5.2	54.9	498.7	0.085	2.98	

<b>Recommended Green</b> <b>Infrastructure Practices</b>	Recharge Potential (Mgal/yr)	TSS Removal Potential (lbs/yr)	Maximum Volume Reduction Potential (gal/storm)	Peak Discharge Reduction Potential (cu. ft./second)	Estimated Size (sq. ft.)	Estimated Cost
Bioretention systems	0.115	19	8,677	0.33	1,465	\$7,325
Pervious pavements	0.967	162	73,274	2.75	6,000	\$150,000





### Marlboro Jewish Center Nursery School

- pervious pavements
  - bioretention / rain gardens
- drainage areas
- [] property line
- 2012 Aerial: NJOIT, OGIS



### MONMOUTH WORSHIP CENTER



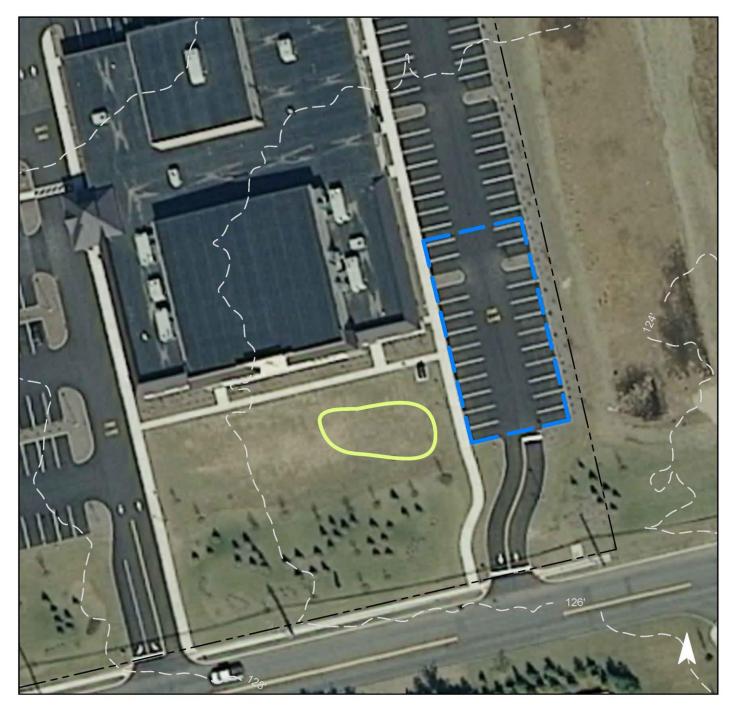
Subwatershed:	Big Brook
Site Area:	590,421 sq. ft.
Address:	37 Vanderburg Road Marlboro, NJ 07746
Block and Lot:	Block 214.07, Lot 61.01



Runoff from the roof and parking lot appears to drain into an existing bioswale. A rain garden can be constructed in the turf grass area south of the Worship Center to capture, treat, and infiltrate some of this runoff. A preliminary soil assessment suggests that more soil testing would be required before determining the soil's suitability for green infrastructure.

Imperv	ious Cover		sting Loads f vious Cover		Runoff Volume from Impervious Cover (Mgal)		
%	sq. ft.	ТР	TN	TSS	For the 1.25" Water Quality Storm	For an Annual Rainfall of 44''	
34	200,752	9.7	101.4	921.7	0.156	5.51	

<b>Recommended Green</b> <b>Infrastructure Practices</b>	Recharge Potential (Mgal/yr)	TSS Removal Potential (lbs/yr)	Maximum Volume Reduction Potential (gal/storm)	Peak Discharge Reduction Potential (cu. ft./second)	Estimated Size (sq. ft.)	Estimated Cost
Bioretention system	0.208	35	15,790	0.59	2,000	\$10,000





### Monmouth Worship Center

- bioretention / rain gardens
- drainage areas
- **[]** property line
- 2012 Aerial: NJOIT, OGIS



# NEW HOPE FOUNDATION: DISCOVERY INSTITUTE



Subwatershed:	Big Brook
Site Area:	435,486 sq. ft.
Address:	80 Conover Road Marlboro, NJ 07746
Block and Lot:	Block 157, Lot 34.02





New Hope has a mix of connected and disconnected downspouts, as well as internal drainage. The paved areas drain into catch basin's and all runoff appears to flow into a detention basin at the site's south end. There are several areas where rain garden can be installed to capture, treat, and infiltrate roof runoff. Parking spaces can also be replaced with pervious pavement to capture and infiltrate stormwater. A preliminary soil assessment suggests that the soils have suitable drainage characteristics for green infrastructure.

Impervio	ous Cover		ting Loads f		Runoff Volume from Impervious Cover (Mgal)		
%	sq. ft.	ТР	TN	TSS	For the 1.25" Water Quality Storm	For an Annual Rainfall of 44''	
46	199,343	9.6	100.7	915.3	0.155	5.47	

<b>Recommended Green</b> <b>Infrastructure Practices</b>	Recharge Potential (Mgal/yr)	TSS Removal Potential (lbs/yr)	Maximum Volume Reduction Potential (gal/storm)	Peak Discharge Reduction Potential (cu. ft./second)	Estimated Size (sq. ft.)	Estimated Cost
Bioretention systems	0.208	35	15,790	0.59	2,000	\$10,000
Pervious pavements	0.256	43	19,411	0.73	2,100	\$52,500





### New Hope Foundation: Discovery Institute

- pervious pavements
  - bioretention / rain gardens
- drainage areas
- [] property line
- 2012 Aerial: NJOIT, OGIS



## **OLD BRICK REFORMED CHURCH**




Subwatershed:	Big Brook
Site Area:	101,307 sq. ft.
Address:	490 County Road 520 Marlboro, NJ 07746
Block and Lot:	Block 159, Lot 13



Roof runoff currently flows into six disconnected downspouts. Each downspout can be rerouted into planter boxes to reuse this runoff. A preliminary soil assessment suggests that the soils have suitable drainage characteristics for green infrastructure.

Impervio	Impervious Cover		sting Loads f vious Cover		Runoff Volume from Impervious Cover (Mgal)		
%	sq. ft.	ТР	TN	TSS	For the 1.25" Water Quality Storm	For an Annual Rainfall of 44''	
9	8,879	0.4	4.5	40.8	0.007	0.24	

<b>Recommended Green</b> <b>Infrastructure Practices</b>	Recharge Potential (Mgal/yr)	TSS Removal Potential (lbs/yr)	Maximum Volume Reduction Potential (gal/storm)	Peak Discharge Reduction Potential (cu. ft./second)	Estimated Size (sq. ft.)	Estimated Cost
Downspout planter boxes	0.034	5	N/A	N/A	72	\$6,000





### Old Brick Reformed Church

- downspout planter boxes
- drainage areas
- [] property line
- 2012 Aerial: NJOIT, OGIS



# **OVERSEAS CHINESE MISSION JIREH CHURCH**



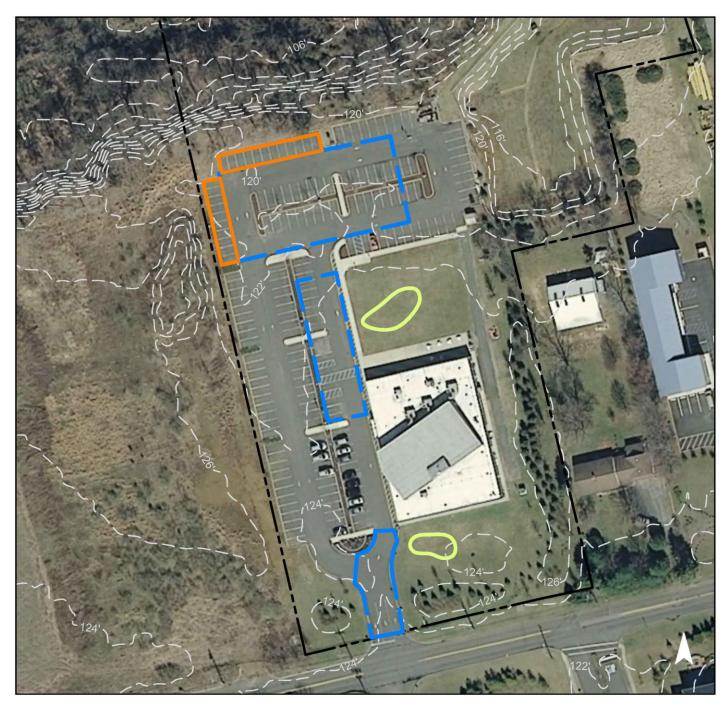
Subwatershed:	Big Brook
Site Area:	436,416 sq. ft.
Address:	55 Vanderburg Road Marlboro, NJ 07746
Block and Lot:	Block 214.07, Lot 60



The building has internal drainage. Parking lot runoff currently flows into storm drains. Bioretention systems can be installed north and south of the facility to capture, treat and infiltrate runoff from the parking lot and driveway. Parking spaces can also be converted into pervious pavement to capture and infiltrate additional stormwater. A preliminary soil assessment suggests that the soils have suitable drainage characteristics for green infrastructure.

Impervio	mpervious Cover Existing Loads from Impervious Cover (lbs/yr)				Runoff Volume from Impervious Cover (Mgal)		
%	sq. ft.	ТР	TN	TSS	For the 1.25" Water Quality Storm	For an Annual Rainfall of 44''	
21	93,423	4.5	47.2	428.9	0.073	2.56	

<b>Recommended Green</b> <b>Infrastructure Practices</b>	Recharge Potential (Mgal/yr)	TSS Removal Potential (lbs/yr)	Maximum Volume Reduction Potential (gal/storm)	Peak Discharge Reduction Potential (cu. ft./second)	Estimated Size (sq. ft.)	Estimated Cost
Bioretention systems	0.255	43	193,343	0.73	2,450	\$12,250
Pervious pavements	0.441	74	33,406	1.25	3,500	\$87,500





### Overseas Chinese Mission Jireh Church

- pervious pavements
  - bioretention / rain gardens
- drainage areas
- [] property line
- 2012 Aerial: NJOIT, OGIS



## SAINT GABRIEL CHURCH



Subwatershed:	Big Brook
Site Area:	843,176 sq. ft.
Address:	100 N Main Street Marlboro, NJ 07746
Block and Lot:	Block 213, Lot 10



This church has several buildings with a mix of connected and disconnected downspouts. The parking lots drain to various catch basins. Runoff appears to flow into a detention basin on site. There are several locations where rain gardens can be installed to capture, treat, and infiltrate runoff from the rooftops as well as from the pavement. Parking spaces can be replaced with porous asphalt to capture additional runoff. A preliminary soil assessment suggests that the soils have suitable drainage characteristics for green infrastructure.

Imper	Impervious Cover		sting Loads f vious Cover		<b>Runoff Volume from Impervious Cover (Mgal)</b>		
%	sq. ft.	ТР	TN	TSS	For the 1.25'' Water Quality Storm For an Annual Rainfall		
31	261,823	12.6	132.2	1,202.1	0.204	7.18	

<b>Recommended Green</b> <b>Infrastructure Practices</b>	Recharge Potential (Mgal/yr)	TSS Removal Potential (lbs/yr)	Maximum Volume Reduction Potential (gal/storm)	Peak Discharge Reduction Potential (cu. ft./second)	Estimated Size (sq. ft.)	Estimated Cost
Bioretention systems	0.782	131	59,249	2.22	7,500	\$37,500
Pervious pavements	1.893	317	143,399	5.38	14,200	\$355,000





### Saint Gabriel Church

- disconnected downspouts
- pervious pavements
  - bioretention / rain gardens
- drainage areas
- [] property line
- 2012 Aerial: NJOIT, OGIS



## THE GODDARD SCHOOL



Subwatershed:	Big Brook
Site Area:	439,844 sq. ft.
Address:	15 School Road Marlboro, NJ 07746
Block and Lot:	Block 221, Lot 1



A bioretention system can be constructed in the front to capture, treat, and infiltrate driveway runoff. Another rain garden can be installed in the back to treat roof runoff by disconnecting two downspouts. Parking spaces can also be replaced with porous asphalt to capture and infiltrate parking lot runoff. A preliminary soil assessment suggests that the soils have suitable drainage characteristics for green infrastructure.

Impervio	Impervious CoverExisting Loads from Impervious Cover (lbs/yr)				Runoff Volume from Impervious Cover (Mgal)		
%	sq. ft.	ТР	TN	TSS	For the 1.25" Water Quality Storm	For an Annual Rainfall of 44''	
14	60,823	2.9	30.7	279.3	0.047	1.67	

<b>Recommended Green</b> <b>Infrastructure Practices</b>	Recharge Potential (Mgal/yr)	TSS Removal Potential (lbs/yr)	Maximum Volume Reduction Potential (gal/storm)	Peak Discharge Reduction Potential (cu. ft./second)	Estimated Size (sq. ft.)	Estimated Cost
Bioretention systems	0.151	25	11,444	0.43	1,725	\$8,625
Pervious pavements	0.540	90	40,893	1.54	2,975	\$74,375





### The Goddard School

- disconnected downspouts
- pervious pavements
  - bioretention / rain gardens
- drainage areas
- [] property line
- 2012 Aerial: NJOIT, OGIS



# MORGANVILLE INDEPENDENT FIRE COMPANY



Subwatershed:	Deep Run
Site Area:	83,070 sq. ft.
Address:	393 NJ Route 79 Marlboro, NJ 07746
Block and Lot:	Block 151, Lot 8

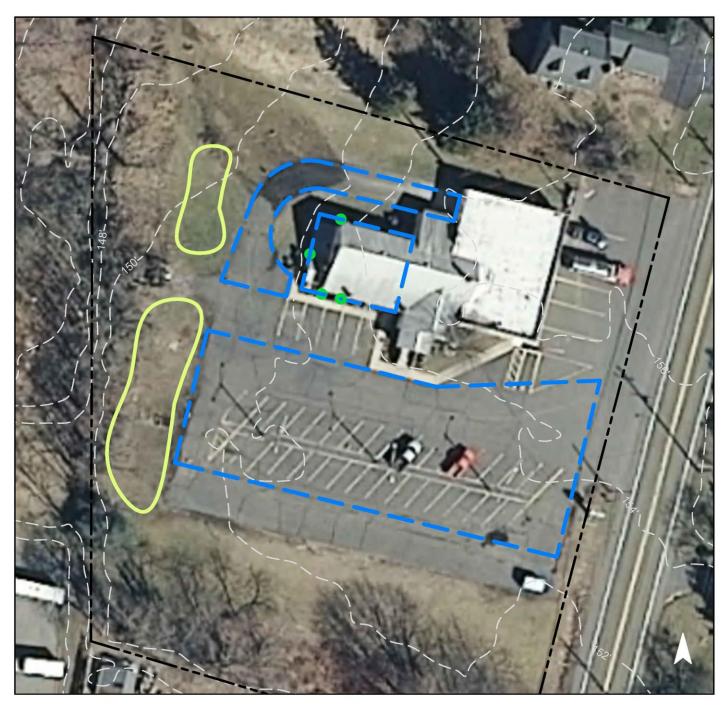




Stormwater from the roof flows into several connected downspouts. The parking lot runoff flows to the west end of the parking lot. Bioretention systems can be installed on the western side of the property to capture, treat, and infiltrate this runoff. A preliminary soil assessment suggests that the soils have suitable drainage characteristics for green infrastructure.

Impervio	ous Cover		sting Loads f vious Cover		Runoff Volume from In	noff Volume from Impervious Cover (Mgal)		
%	sq. ft.	ТР	TN	TSS	For the 1.25'' Water Quality StormFor an Annual Rainfa			
54	44,458	2.1	22.5	204.1	0.035	1.22		

<b>Recommended Green</b> <b>Infrastructure Practices</b>	Recharge Potential (Mgal/yr)	TSS Removal Potential (lbs/yr)	Maximum Volume Reduction Potential (gal/storm)	Peak Discharge Reduction Potential (cu. ft./second)	Estimated Size (sq. ft.)	Estimated Cost
Bioretention systems	0.522	87	39,524	1.48	4,129	\$20,645





Morganville Independent Fire Company

- disconnected downspouts
  - bioretention / rain gardens
- drainage areas
- **[]** property line
- 2012 Aerial: NJOIT, OGIS



## MORGANVILLE UNITED METHODIST



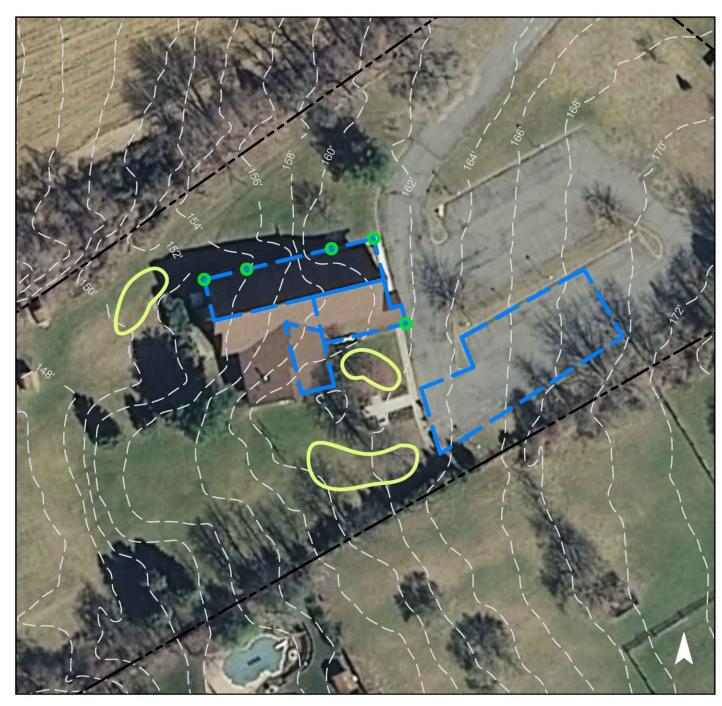
Subwatershed:	Deep Run
Site Area:	216,529 sq. ft.
Address:	215 Conover Road Morganville, NJ 07751
Block and Lot:	Block 160.01, Lot 2



There are three locations where rain gardens can be installed to capture, treat, and infiltrate rooftop runoff by disconnecting and redirecting downspouts. A preliminary soil assessment suggests that the soils have suitable drainage characteristics for green infrastructure.

Impervio	mpervious Cover Existing Loads from Impervious Cover (lbs/yr)				<b>Runoff Volume from Impervious Cover (Mgal)</b>		
%	sq. ft.	ТР	TN	TSS	For the 1.25" Water Quality Storm	For an Annual Rainfall of 44''	
30	65,954	3.2	33.3	302.8	0.051	1.81	

<b>Recommended Green</b> <b>Infrastructure Practices</b>	Recharge Potential (Mgal/yr)	TSS Removal Potential (lbs/yr)	Maximum Volume Reduction Potential (gal/storm)	Peak Discharge Reduction Potential (cu. ft./second)	Estimated Size (sq. ft.)	Estimated Cost
Bioretention systems	0.291	49	22,029	0.83	2,800	\$14,000





#### Morganville United Methodist

- disconnected downspouts
  - bioretention / rain gardens
- drainage areas
- [] property line
- 2012 Aerial: NJOIT, OGIS



# **ROBERTSVILLE BIBLE CHURCH**



Subwatershed:	Deep Run
Site Area:	121,054 sq. ft.
Address:	11 Church Road Morganville, NJ 07751
Block and Lot:	Block 267, Lot 46



Rain gardens can be installed to capture, treat, and infiltrate runoff from the roof by redirecting downspouts. Parking spaces can be replaced with pervious pavement to capture and infiltrate stormwater. A preliminary soil assessment suggests that the soils have suitable drainage characteristics for green infrastructure.

Impervio	ous Cover	IS Cover Existing Loads from Impervious Cover (lbs/yr)			<b>Runoff Volume from Impervious Cover (Mgal)</b>		
%	sq. ft.	ТР	TN	TSS	For the 1.25" Water Quality Storm	For an Annual Rainfall of 44''	
22	26,110	1.3	13.2	119.9	0.020	0.72	

<b>Recommended Green</b> <b>Infrastructure Practices</b>	Recharge Potential (Mgal/yr)	TSS Removal Potential (lbs/yr)	Maximum Volume Reduction Potential (gal/storm)	Peak Discharge Reduction Potential (cu. ft./second)	Estimated Size (sq. ft.)	Estimated Cost
Bioretention systems	0.068	11	5,124	0.19	1,000	\$5,000
Pervious pavements	0.211	35	15,955	0.60	3,119	\$77,975





#### Robertsville Bible Church

- pervious pavements
- bioretention / rain gardens
- drainage areas
- [] property line
- 2012 Aerial: NJOIT, OGIS



## **ROBERTSVILLE BIBLE PARISH**



Subwatershed:	Deep Run
Site Area:	38,754 sq. ft.
Address:	11 Church Road, Morganville, NJ 07751
Block and Lot:	Block 300.02, Lot 1




Stormwater from the roof flows into directly connected downspouts. Parking lot runoff drains into a forested area to the south. The downspouts on the east and west sides of the building can be disconnected into bioretention systems to allow roof runoff to be captured, treated, and infiltrated. Parking lot runoff can be captured and infiltrated by replacing parking spaces with pervious pavement. A preliminary soil assessment suggests that the soils have suitable drainage characteristics for green infrastructure.

Impervi	ous Cover	over Existing Loads from Impervious Cover (lbs/yr)			<b>Runoff Volume from Impervious Cover (Mgal)</b>		
%	sq. ft.	ТР	TN	TSS	For the 1.25" Water Quality Storm	For an Annual Rainfall of 44''	
74	28,574	1.4	14.4	131.2	0.022	0.78	

<b>Recommended Green</b> <b>Infrastructure Practices</b>	Recharge Potential (Mgal/yr)	TSS Removal Potential (lbs/yr)	Maximum Volume Reduction Potential (gal/storm)	Peak Discharge Reduction Potential (cu. ft./second)	Estimated Size (sq. ft.)	Estimated Cost
Bioretention systems	0.141	24	10,696	0.40	1,350	\$6,750
Pervious pavements	0.204	34	15,476	0.58	1,700	\$42,500





Robertsville Bible Parish

- disconnected downspouts
- pervious pavements
  - bioretention / rain gardens
- drainage areas
- [] property line
- 2012 Aerial: NJOIT, OGIS



#### **US POST OFFICE: ROUTE 79**



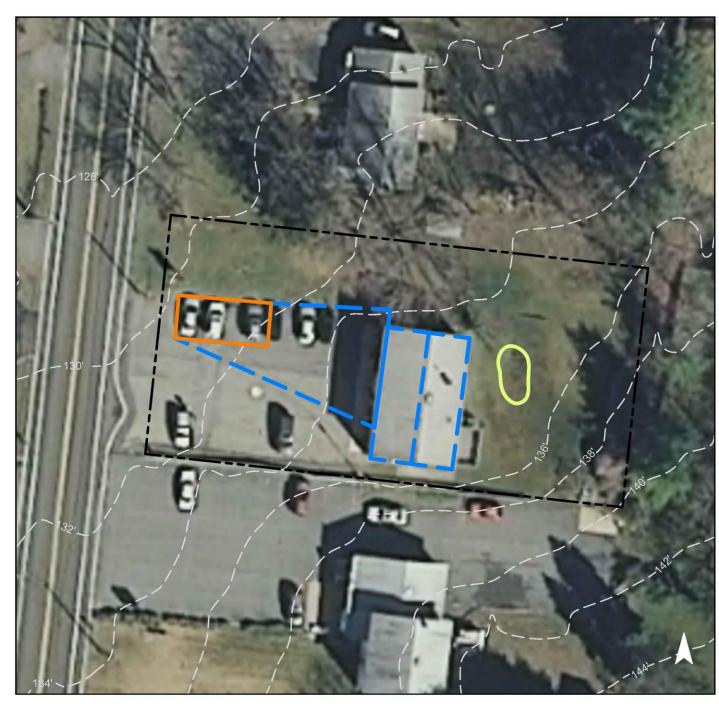
Subwatershed:	Deep Run
Site Area:	20,000 sq. ft.
Address:	248 New Jersey 79 Wickatunk, NJ 07765
Block and Lot:	Block 167, Lot 9



Roof runoff flows through disconnected downspouts into the parking lot, and to the rear of building. Parking spaces can be replaced with pervious pavement to capture parking lot and roof runoff. A rain garden can installed in the rear of the building to capture, treat, and infiltrate roof runoff as well. A preliminary soil assessment suggests that more soil testing would be required before determining the soil's suitability for green infrastructure.

Impervio	ous Cover		ting Loads f		Runoff Volume from In	npervious Cover (Mgal)
%	sq. ft.	ТР	TN	TSS	For the 1.25'' Water Quality Storm   For an Annual Rainfall of	
65	12,999	0.6	6.6	59.7	0.010	0.36

<b>Recommended Green</b> <b>Infrastructure Practices</b>	Recharge Potential (Mgal/yr)	TSS Removal Potential (lbs/yr)	Maximum Volume Reduction Potential (gal/storm)	Peak Discharge Reduction Potential (cu. ft./second)	Estimated Size (sq. ft.)	Estimated Cost
Bioretention systems	0.025	4	1,877	0.07	250	\$1,250
Pervious pavements	0.083	14	6,268	0.24	700	\$17,500





#### US Post Office: Route 79

- pervious pavements
  - bioretention / rain gardens
- drainage areas
- [] property line
- 2012 Aerial: NJOIT, OGIS



#### **US POST OFFICE: TENNENT ROAD**



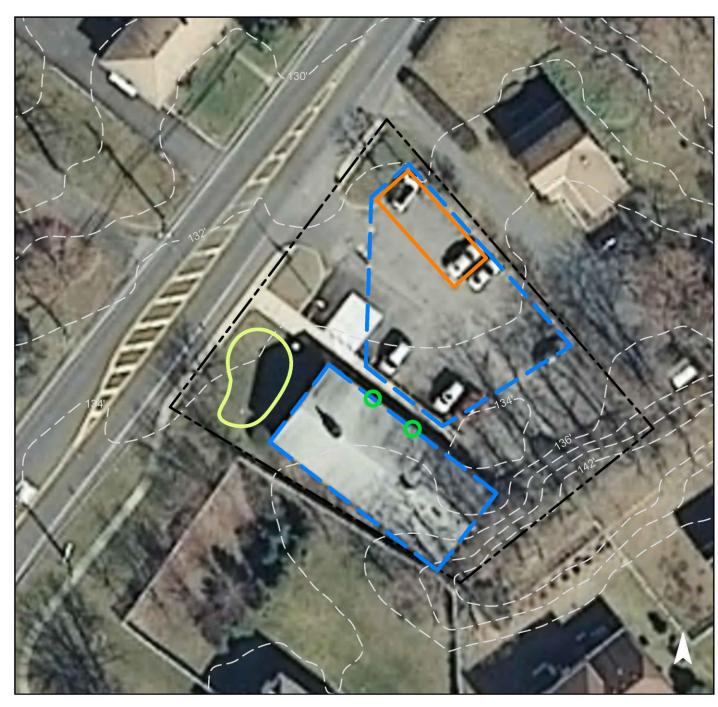
Subwatershed:	Deep Run
Site Area:	19,293 sq. ft.
Address:	113 Tennent Road Morganville, NJ 07751
Block and Lot:	Block 148, Lot 9



Stormwater flows from the roof into connected downspouts on the north face of the building, and disconnected downspouts on the south face. The parking lot drains into a storm drain in the north corner. Downspouts can be redirected into a bioretention system in front of the building to treat roof runoff. Parking lot runoff can be captured by replacing parking spaces with pervious pavement. A preliminary soil assessment suggests that the soils have suitable drainage characteristics for green infrastructure.

Impervio	ous Cover		ting Loads f vious Cover		<b>Runoff Volume from Impervious Cover (Mgal)</b>		
%	sq. ft.	ТР	TN	TSS	For the 1.25'' Water Quality StormFor an Annual Rainfall		
84	16,244	0.8	8.2	74.6	0.013	0.45	

<b>Recommended Green</b> <b>Infrastructure Practices</b>	Recharge Potential (Mgal/yr)	TSS Removal Potential (lbs/yr)	Maximum Volume Reduction Potential (gal/storm)	Peak Discharge Reduction Potential (cu. ft./second)	Estimated Size (sq. ft.)	Estimated Cost
Bioretention systems	0.093	16	7,024	0.26	890	\$4,450
Pervious pavements	0.137	23	10,367	0.39	850	\$21,250





#### US Post Office: Tennent Road

- disconnected downspouts
- pervious pavements
  - bioretention / rain gardens
- drainage areas
- [] property line
- 2012 Aerial: NJOIT, OGIS



## **COMMERCIAL COMPLEX**



Subwatershed:	Matawan Creek
Site Area:	132,149 sq. ft.
Address:	479 NJ-79 Marlboro, NJ 07746
Block and Lot:	Block 122, Lot 31



This commercial complex contains several connected downspouts and storm drains that release stormwater into an existing bioswale. A rain garden can be constructed near the road to capture, treat, and infiltrate runoff. Pervious pavement can replace traditional asphalt in parking areas, to capture and infiltrate additional stormwater. A preliminary soil assessment suggests that the soils have suitable drainage characteristics for green infrastructure.

Impervio	ous Cover		ting Loads f vious Cover	Loads from Cover (lbs/yr) Runoff Volume from Impervious Cover (Mgal)		
%	sq. ft.	ТР	TN	TSS	For the 1.25'' Water Quality StormFor an Annual Rainfall	
90	118,520	5.7	59.9	544.2	0.092	3.25

<b>Recommended Green</b> <b>Infrastructure Practices</b>	Recharge Potential (Mgal/yr)	TSS Removal Potential (lbs/yr)	Maximum Volume Reduction Potential (gal/storm)	Peak Discharge Reduction Potential (cu. ft./second)	Estimated Size (sq. ft.)	Estimated Cost
Bioretention systems	0.099	17	7,532	0.28	700	\$3,500
Pervious pavements	0.782	131	59,219	2.22	5,400	\$135,000





#### **Commercial Complex**

- disconnected downspouts
- pervious pavements
  - bioretention / rain gardens
- drainage areas
- [] property line
- 2012 Aerial: NJOIT, OGIS



## **CONGREGATION OHEV SHALOM: CHAI BUILDING**



Subwatershed:	McGellairds Brook
Site Area:	447,824 sq. ft.
Address:	46 Topanemus Road Marlboro, NJ 07746
Block and Lot:	Block 339, Lot 91





This site has both connected and disconnected downspouts; disconnected downspouts flow onto the grass. The parking lot also flows into the surrounding turf grass. Rain gardens can be installed to capture, treat, and infiltrate this runoff, as well as some roof runoff. A preliminary soil assessment suggests that the soils have suitable drainage characteristics for green infrastructure.

Impervio	ous Cover		sting Loads f vious Cover		Runoff Volume from Impervious Cover (Mgal)		
%	sq. ft.	ТР	TN	TSS	For the 1.25'' Water Quality Storm   For an Annual Rainfall		
40	181,345	8.7	91.6	832.6	0.141	4.97	

<b>Recommended Green</b> <b>Infrastructure Practices</b>	Recharge Potential (Mgal/yr)	TSS Removal Potential (lbs/yr)	Maximum Volume Reduction Potential (gal/storm)	Peak Discharge Reduction Potential (cu. ft./second)	Estimated Size (sq. ft.)	Estimated Cost
Bioretention systems	2.809	470	212,799	7.99	17,516	\$87,580





#### Congregation Ohev Shalom: Chai Building

- bioretention / rain gardens
- drainage areas
- **[]** property line
- 2012 Aerial: NJOIT, OGIS



# MARLBORO FREE PUBLIC LIBRARY



Subwatershed:	McGellairds Brook
Site Area:	181,474 sq. ft.
Address:	1 Library Court Marlboro, NJ 07746
Block and Lot:	Block 253, Lot 35.02



This library's parking lot drains into a turf grass field. Rain gardens can capture, treat, and infiltrate this runoff, as well as some of the buildings rooftop runoff. A preliminary soil assessment suggests that the soils have suitable drainage characteristics for green infrastructure.

Impervio	ous Cover		sting Loads f vious Cover		Runoff Volume from In	npervious Cover (Mgal)
%	sq. ft.	ТР	TN	TSS	For the 1.25'' Water Quality Storm   For an Annual Rainfall	
35	63,696	3.1	32.2	295.5	0.050	1.75

<b>Recommended Green</b> <b>Infrastructure Practices</b>	Recharge Potential (Mgal/yr)	TSS Removal Potential (lbs/yr)	Maximum Volume Reduction Potential (gal/storm)	Peak Discharge Reduction Potential (cu. ft./second)	Estimated Size (sq. ft.)	Estimated Cost
Bioretention systems	0.988	165	74,852	2.81	9,031	\$45,155





#### Marlboro Free Public Library

- bioretention / rain gardens
- drainage areas
- **[]** property line
- 2012 Aerial: NJOIT, OGIS



#### MARLBORO MUNICIPAL COURT & DPW



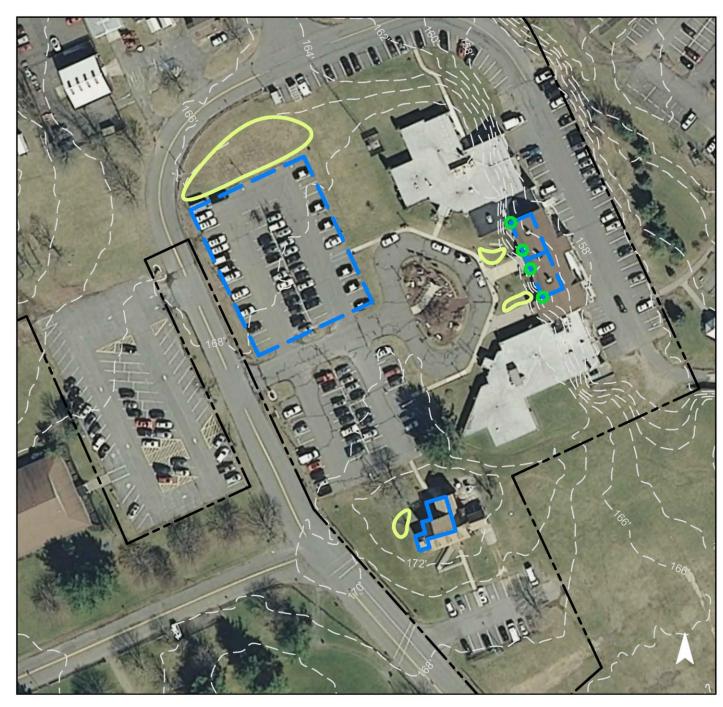
Subwatershed:	McGellairds Brook
Site Area:	763,268 sq. ft.
Address:	1979 Township Drive Marlboro, NJ 07746
Block and Lot:	Block 253, Lot 37.01

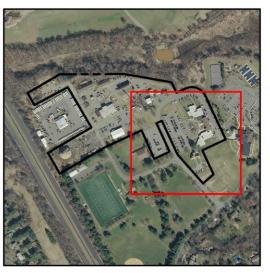


Several buildings have either connected downspouts or internal drainage. One building has disconnected downspouts that releases runoff onto the grass. Bioretention systems can be installed to capture, treat, and infiltrate both roof and parking lot runoff. A preliminary soil assessment suggests that the soils have suitable drainage characteristics for green infrastructure.

Impervio	ous Cover		sting Loads f vious Cover		Runoff Volume from In	npervious Cover (Mgal)
%	sq. ft.	ТР	TN	TSS	For the 1.25" Water Quality Storm	For an Annual Rainfall of 44''
55	417,068	20.1	210.6	1,914.9	0.325	11.44

<b>Recommended Green</b> <b>Infrastructure Practices</b>	Recharge Potential (Mgal/yr)	TSS Removal Potential (lbs/yr)	Maximum Volume Reduction Potential (gal/storm)	Peak Discharge Reduction Potential (cu. ft./second)	Estimated Size (sq. ft.)	Estimated Cost
Bioretention systems	0.650	109	49,256	1.85	6,116	\$30,580





#### Marlboro Municipal Court & DPW

- disconnected downspouts
  - bioretention / rain gardens
- drainage areas
- [] property line
- 2012 Aerial: NJOIT, OGIS



## MARLBORO RECREATION CENTER



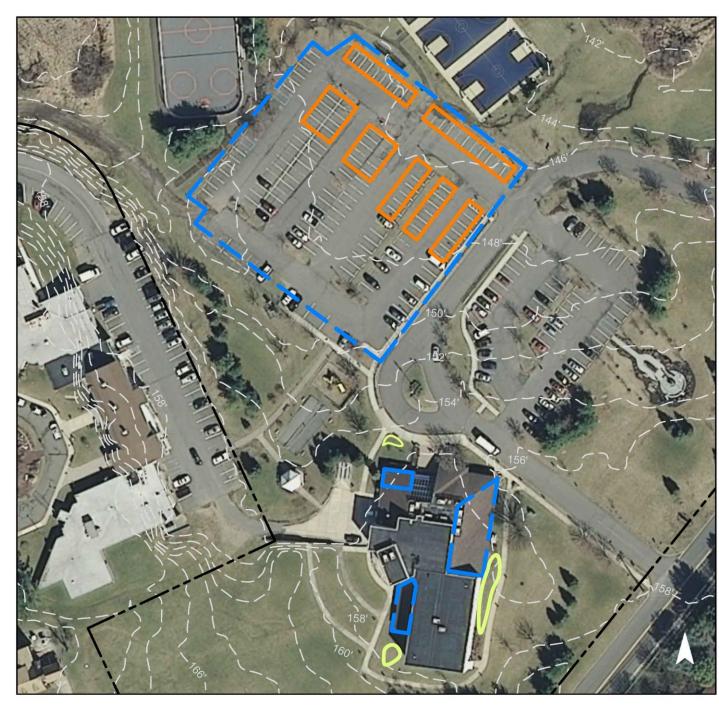
Subwatershed:	McGellairds Brook
Site Area:	2,812,956 sq. ft.
Address:	1996 Recreation Way Marlboro, NJ 07746
Block and Lot:	Block 253, Lot 36.02



The recreation center's parking lot drains to the north. Parking spaces can be converted into pervious pavement to capture and infiltrate this runoff. The building already has disconnected downspouts that flow onto the grass and then into catch basins. Rain gardens can be installed to capture, treat and infiltrate this runoff. A preliminary soil assessment suggests that the soils have suitable drainage characteristics for green infrastructure.

Impervio	ous Cover		ting Loads f vious Cover		Runoff Volume from In	Runoff Volume from Impervious Cover (Mgal)		
%	sq. ft.	ТР	TN	TSS	For the 1.25'' Water Quality Storm For an Annual Rainfall			
7	190,231	9.2	96.1	873.4	0.148	5.22		

<b>Recommended Green</b> <b>Infrastructure Practices</b>	Recharge Potential (Mgal/yr)	TSS Removal Potential (lbs/yr)	Maximum Volume Reduction Potential (gal/storm)	Peak Discharge Reduction Potential (cu. ft./second)	Estimated Size (sq. ft.)	Estimated Cost
Bioretention systems	0.120	20	9,081	0.34	1,150	\$5,750
Pervious pavements	1.692	283	128,155	4.81	10,378	\$259,450





Marlboro Recreation Center

- pervious pavements
  - bioretention / rain gardens
- drainage areas
- [] property line
- 2012 Aerial: NJOIT, OGIS



# SOLOMON SCHECHTER DAY SCHOOL



Subwatershed:	McGellairds Brook
Site Area:	122,380 sq. ft.
Address:	22 School Road Marlboro, NJ 07746
Block and Lot:	Block 355, Lot 5



Rain gardens can be constructed at several locations to capture, treat, and infiltrate roof runoff. An additional rain garden can be installed to manage runoff from the driveway. A row of parking spaces can be replaced with pervious pavement to capture and infiltrate parking lot runoff. A preliminary soil assessment suggests that the soils have suitable drainage characteristics for green infrastructure.

Impervio	ous Cover		isting Loads from rvious Cover (lbs/yr) Runoff Volume from Impervious			npervious Cover (Mgal)
%	sq. ft.	ТР	TN	TSS	For the 1.25'' Water Quality Storm For an Annual Rainfall	
73	89,346	4.3	45.1	410.2	0.070	2.45

<b>Recommended Green</b> <b>Infrastructure Practices</b>	Recharge Potential (Mgal/yr)	TSS Removal Potential (lbs/yr)	Maximum Volume Reduction Potential (gal/storm)	Peak Discharge Reduction Potential (cu. ft./second)	Estimated Size (sq. ft.)	Estimated Cost
Bioretention systems	0.136	23	10,307	0.39	1,300	\$6,500
Pervious pavements	0.324	54	24,572	0.92	1,900	\$47,500





#### Solomon Schechter Day School

- pervious pavements
  - bioretention / rain gardens
- drainage areas
- [] property line
- 2012 Aerial: NJOIT, OGIS



# US POST OFFICE: MAIN STREET COMPLEX



Subwatershed:	McGellairds Brook
Site Area:	345,464 sq. ft.
Address:	8 South Main Street # 1 Marlboro, NJ 07746
Block and Lot:	Block 351, Lot 3

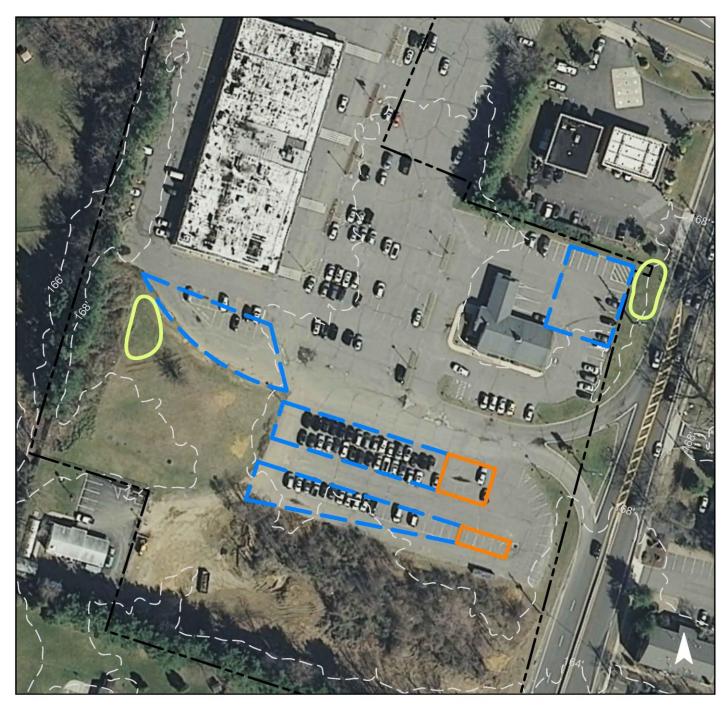




Stormwater from the roof flows through disconnected downspouts onto the pavement. Rain gardens can be constructed at two locations to capture, treat, and infiltrate parking lot runoff. Parking spaces can also be replaced with pervious pavement to capture and infiltrate additional stormwater. A preliminary soil assessment suggests that the soils have suitable drainage characteristics for green infrastructure.

Impervio	ous Cover		sting Loads f vious Cover		<b>Runoff Volume from Impervious Cover (Mgal)</b>						
%	sq. ft.	ТР	TN	TSS	For the 1.25" Water Quality Storm	For an Annual Rainfall of 44''					
63	218,758	10.5	110.5	1,004.4	0.170	6.00					

<b>Recommended Green</b> <b>Infrastructure Practices</b>	Recharge Potential (Mgal/yr)	TSS Removal Potential (lbs/yr)	Maximum Volume Reduction Potential (gal/storm)	Peak Discharge Reduction Potential (cu. ft./second)	Estimated Size (sq. ft.)	Estimated Cost
Bioretention systems	0.339	57	25,664	0.96	3,250	\$16,250
Pervious pavements	0.358	60	27,085	1.02	3,000	\$75,000





#### US Post Office: Main Street Complex

- pervious pavements
  - bioretention / rain gardens
- drainage areas
- [] property line
- 2012 Aerial: NJOIT, OGIS



d. Summary of Existing Conditions

#### Summary of Existing Site Conditions

						•					Runoff Volumes fr	om I.C.
				<b>T</b> .		sting Annua	1		I.C.	I.C.	Water Quality Storm	A 1
Subwatershed/Site Name/Total Site Info/GI Practice	Area	Area (SE)	Block	Lot	TP (lb/ym)	TN (1h/ww)	TSS (lb/wr)	I.C.	Area	Area (SE)	(1.25" over 2-hours)	Annual (Maal)
	(ac)	(SF)			(lb/yr)	(lb/yr)	(lb/yr)	%	(ac)	(SF)	(Mgal)	(Mgal)
<b>BIG BROOK SUBWATERSHED</b>	122.15	5,320,862			78.8	826.0	7,509.4		37.55	1,635,547	1.274	44.86
Gordon's Corner Water Company Total Site Info	2.60	113,346	214.07	64.01	2.5	26.7	242.3	47	1.21	52,777	0.041	1.45
Marlboro High School Total Site Info	48.82	2,126,645	225	199	31.3	327.8	2,980.3	31	14.90	649,107	0.506	17.80
Marlboro Jewish Center Nursery School Total Site Info	5.38	234,220	322	20	5.2	54.9	498.7	46	2.49	108,619	0.085	2.98
Monmouth Worship Center Total Site Info	13.55	590,421	214.07	61.01	9.7	101.4	921.7	34	4.61	200,752	0.156	5.51
New Hope Foundation: Discovery Instititute Total Site Info	10.00	435,486	157	34.02	9.6	100.7	915.3	46	4.58	199,343	0.155	5.47
Old Brick Reformed Church Total Site Info	2.33	101,307	159	13	0.4	4.5	40.8	9	0.20	8,879	0.007	0.24
Overseas Chinese Mission Jireh Church Total Site Info	10.02	436,416	214.07	60	4.5	47.2	428.9	21	2.14	93,423	0.073	2.56
Saint Gabriel Church Total Site Info	19.36	843,176	213	10	12.6	132.2	1,202.1	31	6.01	261,823	0.204	7.18
The Goddard School Total Site Info	10.10	439,844	221	1	2.9	30.7	279.3	14	1.40	60,823	0.047	1.67
DEEP RUN SUBWATERSHED	11.45	498,700			9.4	98.2	892.3		4.46	194,339	0.151	5.33
Morganville Independent Fire Company Total Site Info	1.91	83,070	151	8	2.1	22.5	204.1	54	1.02	44,458	0.035	1.22
Morganville United Methodist Total Site Info	4.97	216,529	160.01	2	3.2	33.3	302.8	30	1.51	65,954	0.051	1.81

1

#### Summary of Existing Site Conditions

											Runoff Volumes f	rom I.C.
					Exis	sting Annual	Loads		I.C.	I.C.	Water Quality Storm	
Subwatershed/Site Name/Total Site Info/GI Practice	Area	Area	Block	Lot	TP	TN	TSS	I.C.	Area	Area	(1.25" over 2-hours)	Annual
	(ac)	(SF)			(lb/yr)	(lb/yr)	(lb/yr)	%	(ac)	(SF)	(Mgal)	(Mgal)
Robertsville Bible Church												
Total Site Info	2.78	121,054	267	46	1.3	13.2	119.9	22	0.60	26,110	0.020	0.72
	2.78	121,034	207	40	1.3	13.2	119.9		0.00	20,110	0.020	0.72
Robertsville Bible Parish												
Total Site Info	0.89	38,754	300.02	1	1.4	14.4	131.2	74	0.66	28,574	0.022	0.78
US Post Office: Route 79												
Total Site Info	0.46	20,000	167	9	0.6	6.6	59.7	65	0.30	12,999	0.010	0.36
US Post Office - Tennent Rd	0.44	10.000	1.40	0	0.0	0.2		0.4	0.07	16044	0.012	0.45
Total Site Info	0.44	19,293	148	9	0.8	8.2	74.6	84	0.37	16,244	0.013	0.45
MATAWAN CREEK SUBWATERSHED	3.03	132,149			5.7	59.9	544.2		2.72	118,520	0.092	3.25
	5.05	152,147			5.1	57.7	5-11.2		2.72	110,520	0.072	3.20
Commercial Complex												
Total Site Info	3.03	132,149	122	31	5.7	59.9	544.2	90	2.72	118,520	0.092	3.25
MCGELLAIRDS BROOK SUBWATERSHED	107.29	4,673,367			55.9	586.1	5,328.0		26.64	1,160,444	0.904	31.83
Congregation Obey Shelom, Chai Puilding												
Congregation Ohev Shalom: Chai Building Total Site Info	10.28	447,824	339	91	8.7	91.6	832.6	40	4.16	181,345	0.141	4.97
	10.28	447,824	559	91	0.7	91.0	852.0	40	4.10	101,545	0.141	4.77
Marlboro Free Public Library												
Total Site Info	4.17	181,474	253	35.02	3.1	32.2	292.5	35	1.46	63,696	0.050	1.75
		,								,		
Marlboro Municipal Court & DPW												
Total Site Info	17.52	763,268	253	37.01	20.1	210.6	1,914.9	55	9.57	417,068	0.325	11.44
Marlboro Recreation Center		0.010.075	0.50	26.02	0.0		070 1	_	4.05	100 221	0.1.10	5.00
Total Site Info	64.58	2,812,956	253	36.02	9.2	96.1	873.4	7	4.37	190,231	0.148	5.22
Solomon Schoolter Dev School												
Solomon Schechter Day School Total Site Info	2.81	122,380	355	5	4.3	45.1	410.2	73	2.05	89,346	0.070	2.45
	2.01	122,300	555	5	т.Ј	73.1	710.2	15	2.03	07,540	0.070	2.TJ

#### Summary of Existing Site Conditions

											Runoff Volumes f	rom I.C.
					Exi	sting Annual	Loads		I.C.	I.C.	Water Quality Storm	Ī
Subwatershed/Site Name/Total Site Info/GI Practice	Area	Area	Block	Lot	TP	TN	TSS	I.C.	Area	Area	(1.25" over 2-hours)	Annual
	(ac)	(SF)			(lb/yr)	(lb/yr)	(lb/yr)	%	(ac)	(SF)	(Mgal)	(Mgal)
												-
US Post Office: Main Street Complex												
Total Site Info	7.93	345,464	351	3	10.5	110.5	1,004.4	63	5.02	218,758	0.170	6.00

		Potential Ma	nagement Area			Max Volume	Peak Discharge					
	i			Recharge	TSS Removal	Reduction	Reduction	Size of	Unit		Total	I.C.
	Subwatershed/Site Name/Total Site Info/GI Practice	Area	Area	Potential	Potential	Potential	Potential	BMP	Cost	Unit	Cost	Treated
		(SF)	(ac)	(Mgal/yr)	(lbs/yr)	(gal/storm)	(cfs)	(SF)	(\$)		(\$)	%
	<b>BIG BROOK SUBWATERSHED</b>	289,677	6.65	7.548	1,263	743,272	21.37	56,462			\$1,050,850	17.7%
1	Gordon's Corner Water Company											
	Bioretention systems/rain gardens	3,270	0.08	0.085	14	6,455	0.24	820	5	SF	\$4,100	6.2%
	Pervious pavements	17,269	0.40	0.450	75	34,086	1.28	2,500	25	SF	\$62,500	32.7%
	Total Site Info	20,539	0.47	0.535	90	40,541	1.52	3,320			\$66,600	38.9%
2	Marlboro High School											
	Bioretention systems/rain gardens	1,700	0.04	0.044	7	3,359	0.13	285	5	SF	\$1,425	0.3%
	Pervious pavements	42,906	0.98	1.118	187	84,696	3.18	6,870	25	SF	\$171,750	6.6%
	Total Site Info	44,606	1.02	1.162	195	88,055	3.31	7,155			\$173,175	6.9%
3	Marlboro Jewish Center Nursery School											
	Bioretention systems/rain garden	4,395	0.10	0.115	19	8,677	0.33	1,465	5	SF	\$7,325	4.0%
	Pervious pavements	37,120	0.85	0.967	162	73,274	2.75	6,000	25	SF	\$150,000	34.2%
	Total Site Info	41,515	0.95	1.082	181	81,951	3.08	7,465			\$157,325	38.2%
4	Monmouth Worship Center											
	Bioretention systems/rain gardens	8,000	0.18	0.208	35	15,790	0.59	2,000	5	SF	\$10,000	4.0%
	Total Site Info	8,000	0.18	0.208	35	15,790	0.59	2,000			\$10,000	4.0%
5	New Hope Foundation: Discovery Institute											
	Bioretention systems/rain gardens	8,000	0.18	0.208	35	15,790	0.59	2,000	5	SF	\$10,000	4.0%
	Pervious pavements	9,832	0.23	0.256	43	19,411	0.73	2,100	25	SF	\$52,500	4.9%
	Total Site Info	17,832	0.41	0.465	78	35,201	1.32	4,100			\$62,500	8.9%
6	Old Brick Reformed Church											
	Downspout planter boxes	1,290	0.03	0.034	5	N/A	N/A	72	1000	box	\$6,000	14.5%
	Total Site Info	1,290	0.03	0.034	5			72			\$6,000	14.5%
7	<b>Overseas Chinese Mission Jireh Church</b>											
	Bioretention systems/rain gardens	9,800	0.22	0.255	43	193,343	0.73	2,450	5	SF	\$12,250	10.5%
	Pervious pavements	16,922	0.39	0.441	74	33,406	1.25	3,500	25	SF	\$87,500	18.1%
	Total Site Info	26,722	0.61	0.696	117	226,749	1.98	5,950			\$99,750	28.6%

Subwatershed/Site Name/Total Site Info/GI Practice   Area (SF)   Reduction (SF)   TSS Removal Potential (Mgalyr)   Reduction Potential (Ibsy)   Reduction (cfs)   Size of (SF)   Unit (S)   Total Unit (S)   Total (S)     8   Saint Gabriel Church Bioretention systems/rain gardens   30,015   0.69   0.782   131   59,249   2.22   7,500   5   SI   SI   \$37,500   5     9   Total Site Info   102,659   2.64   1.67   1.893   317   143,399   5.38   14,200   2.5   SF   \$355,000   5   SF   \$36,625   5   448   202,648   7.60   21.700   \$32,500   2   337   143,339   5.38   14,200   2.5   SF   \$36,625   337,500   2   SF   \$37,500   2   SF   \$36,625   337,500   2   SF   \$36,625   337,500   2   SF   \$37,437,500   2   SF   \$37,437,500   2   SF   \$37,437,500   2   SF   \$37,437,500   2   SF   \$37,437	Dotanti	Potential Management Area	Max Volu	ne Peak Discharge				
Subwatershed/Site Name/Total Site Info/GI Practice   Area (SF)   Potential (ac)   Potential (Mgal/yr)   Potential (bs/yr)   Potential (gal/storm)   Potential (cfs)   BMP (SF)   Cost (S)   Unit   Cost (S)   1     8   Saint Gabriel Church Bioretention systems/rain gardens   30,015   0.69   0.782   131   59,249   2.22   7,500   5   SF   \$355,000   5     9   The Goddard School Bioretention systems/rain gardens   5,796   0.13   0.151   25   11,444   0.433   1,725   5   SF   \$383,000   5     9   The Goddard School Bioretention systems/rain gardens   5,796   0.13   0.151   25   11,444   0.433   1,725   5   SF   \$383,000   5     10   Morganville Info   0.691   106   52,337   1.97   2,700   5   SF   \$26,514   0.61   0.691   116   52,337   1.97   2,700   5   SF   \$21,1320   5     10   Morganville Independent Fire Company Bioretention systems/rain gardens </th <th>Totentia</th> <th></th> <th></th> <th>-</th> <th>Unit</th> <th></th> <th>Total</th> <th>I.C.</th>	Totentia			-	Unit		Total	I.C.
(SF)   (ac)   (Mgalyr)   (bsyr)   (gal/storm)   (cfs)   (SF)   (s)   (s)     8   Saint Gabriel Church Bioretention systems/rain gardens   30,015   0.69   0.782   131   59,249   2.22   7,500   5   SF   \$37,500     9   Total Site Info   102,659   2.36   2.475   448   202,648   7,60   21,700   25   SF   \$352,500   3325,000   333,000   3325,000   3325,000   333,000   333,000   3325,00   333,000   333,000	te Name/Total Site Info/GI Practice	-	e			Unit		Treated
8 Saint Gabriel Church Bioretention systems/rain gardens 30,015 0.69 0.782 131 59,249 2.22 7,500 5 SF \$37,500   Pervious pavements 72,644 1.67 1.893 317 143,399 5.38 14,200 25 SF \$335,000   9 The Goddard School Bioretention systems/rain gardens 5,796 0.13 0.151 25 11,444 0.43 1,725 5 SF \$38,000 \$392,500 2   9 The Goddard School Bioretention systems/rain gardens 5,796 0.13 0.151 25 11,444 0.43 1,725 5 SF \$88,625   Pervious pavements 20,718 0.48 0.540 90 40,893 1.54 2,975 25 SF \$74,375 10   DEEP RUN SUBWATERSHED 68,057 1.56 1.773 297 134,340 5.04 16,788 \$211,320 3   10 Morganville Independent Fire Company Bioretention systems/rain gardens 20,023 0.46 0.522 87 39,524 1.48 4,129 \$20,645 4						Om		%
Bioretention systems/rain gardens 30,015 0.69 0.782 131 59,249 2.22 7,500 5 SF \$37,500   Pervious pavements 72,644 1.67 1.893 317 143,399 5.38 14,200 25 SF \$335,000 5   9 The Goddard School Bioretention systems/rain gardens 5,796 0.13 0.151 25 11,444 0.43 1,725 5 SF \$8,625   Pervious pavements 20,718 0.48 0.540 90 40,893 1.54 2.97 4.700 5 SF \$8,625   DEEP RUN SUBWATERSHED 68,057 1.56 1.773 297 134,340 5.04 16,788 \$211,320 3   10 Morganville Independent Fire Company Bioretention systems/rain gardens 20,023 0.46 0.522 87 39,524 1.48 4,129 5 SF \$20,645 3   11 Morganville Independent Fire Company Bioretention systems/rain gardens 20,023 0.46 0.522 87 39,524 1.48 4,129 5 SF \$20,645 <	(01)				(Ψ)	L	(4)	70
Pervious pavements 72,644 1.67 1.893 317 143,399 5.38 14,200 25 SF \$355,000 3392,500 339   9 The Goddard School Bioretention systems/rain gardens 5,796 0.13 0.151 25 11,444 0.43 1,725 5 SF \$\$8,625   9 The Goddard School Bioretention systems/rain gardens 5,796 0.13 0.151 25 11,444 0.43 1,725 5 SF \$\$8,625   9 DEEP RUN SUBWATERSHED 68,057 1.56 1.773 297 134,340 5.04 16,788 \$\$211,320 3   10 Morganville Independent Fire Company Bioretention systems/rain gardens 20,023 0.46 0.522 87 39,524 1.48 4,129 5 SF \$\$20,645 3   11 Morganville United Methodist Bioretention systems/rain gardens 11,160 0.26 0.291 49 22,029 0.83 2.800 5 SF \$\$14,000 3   12 Robertsville Bible Church Bioretention systems/rain gardens 2.596 0.06 0.068 11	hurch							
Total Site Info 102,659 2.36 2.675 448 202,648 7.60 21,700 \$392,500 2.39   9 The Goddard School Bioretention systems/rain gardens 5,796 0.13 0.151 25 11,444 0.43 1,725 5 SF \$\$8,625   Pervious pavements 20,718 0.48 0.540 90 40,893 1.54 2,975 25 SF \$\$74,375 333,000 <td>ystems/rain gardens 30,01</td> <td>gardens 30,015 0.69 0.78</td> <td>82 131 59,249</td> <td>2.22 7,500</td> <td>5</td> <td>SF</td> <td>\$37,500</td> <td>11.5%</td>	ystems/rain gardens 30,01	gardens 30,015 0.69 0.78	82 131 59,249	2.22 7,500	5	SF	\$37,500	11.5%
9 The Goddard School Bioretention systems/rain gardens 5,796 0.13 0.151 25 11,444 0.43 1,725 5 SF \$\$8,625   Pervious pavements 20,718 0.48 0.540 90 40,893 1.54 2,975 25 SF \$\$74,375 5 \$\$F \$\$83,000 \$\$   0 DEEP RUN SUBWATERSHED 68,057 1.56 1.773 297 134,340 5.04 16,788 \$\$211,320 \$\$   10 Morganville Independent Fire Company Bioretention systems/rain gardens 20,023 0.46 0.522 87 39,524 1.48 4,129 5 \$\$ \$\$ \$\$20,645 \$\$   11 Morganville United Methodist Bioretention systems/rain gardens 11,160 0.26 0.291 49 22,029 0.83 2,800 5 \$\$ \$\$14,000 \$\$ \$\$14,000 \$\$ \$\$14,000 \$\$ \$\$ \$\$14,000 \$\$ \$\$14,000 \$\$ \$\$ \$\$ \$\$14,000 \$\$ \$\$ \$\$ \$\$ \$\$ \$\$ \$\$ \$\$ \$\$ \$\$ \$\$	ements 72,64	72,644 1.67 1.89	93 317 143,399	5.38 14,200	25	SF	\$355,000	27.7%
Bioretention systems/rain gardens 5,796 0.13 0.151 25 11,444 0.43 1,725 5 SF \$88,625   Pervious pavements 20,718 0.48 0.540 90 40,893 1.54 2,975 25 SF \$74,375 37   Total Site Info 68,057 1.56 1.773 297 134,340 5.04 16,788 \$211,320 38   Morganville Independent Fire Company Bioretention systems/rain gardens 20,023 0.46 0.522 87 39,524 1.48 4,129 5 SF \$20,645 43   Morganville Independent Fire Company Bioretention systems/rain gardens 20,023 0.46 0.522 87 39,524 1.48 4,129 5 SF \$20,645 44   Morganville United Methodist Bioretention systems/rain gardens 11,160 0.26 0.291 49 22,029 0.83 2,800 5 SF \$14,000 \$14,000 \$14,000 \$14,000 \$14,000 \$14,000 \$14,000 \$14,000 \$14,000 \$14,000 \$14,000 \$14,000 \$14,000 \$2 \$SF	čo 102,65	102,659 2.36 2.67	75 448 202,648	7.60 21,700			\$392,500	39.2%
Bioretention systems/rain gardens 5,796 0.13 0.151 25 11,444 0.43 1,725 5 SF \$88,625   Pervious pavements 20,718 0.48 0.540 90 40,893 1.54 2,975 25 SF \$74,375 37   Total Site Info 68,057 1.56 1.773 297 134,340 5.04 16,788 \$211,320 38   Morganville Independent Fire Company Bioretention systems/rain gardens 20,023 0.46 0.522 87 39,524 1.48 4,129 5 SF \$20,645 43   Morganville United Methodist Bioretention systems/rain gardens 20,023 0.46 0.522 87 39,524 1.48 4,129 5 SF \$20,645 44   Morganville United Methodist Bioretention systems/rain gardens 11,160 0.26 0.291 49 22,029 0.83 2,800 5 SF \$14,000 \$14,000 \$14,000 \$14,000 \$14,000 \$14,000 \$14,000 \$14,000 \$14,000 \$14,000 \$14,000 \$14,000 \$14,000 \$14,000 \$14,000	chool							
Pervious pavements Total Site Info 20,718 26,514 0.48 0.61 0.540 0.691 90 116 40,893 52,337 1.54 1.97 2.975 4,700 25 SF \$74,375 \$83,000 30.00   DEEP RUN SUBWATERSHED 68,057 1.56 1.773 297 134,340 5.04 16,788 \$211,320 30.00   10 Morganville Independent Fire Company Bioretention systems/rain gardens 20,023 0.46 0.522 87 39,524 1.48 4,129 5 SF \$20,645 5   11 Morganville United Methodist Bioretention systems/rain gardens 11,160 0.26 0.291 49 22,029 0.83 2,800 5 SF \$14,000 314,		gardens 5,796 0.13 0.15	51 25 11,444	0.43 1,725	5	SF	\$8,625	9.5%
Total Site Info 26,514 0.61 0.691 116 52,337 1.97 4,700 \$83,000 4   DEEP RUN SUBWATERSHED 68,057 1.56 1.773 297 134,340 5.04 16,788 \$211,320 5   10 Morganville Independent Fire Company Bioretention systems/rain gardens 20,023 0.46 0.522 87 39,524 1.48 4,129 5 SF \$20,645 5   11 Morganville United Methodist Bioretention systems/rain gardens 11,160 0.26 0.291 49 22,029 0.83 2,800 5 SF \$14,000 5   12 Robertsville Bible Church Bioretention systems/rain gardens 2,596 0.06 0.068 11 5,124 0.19 1,000 5 SF \$5,000							,	34.1%
10 Morganville Independent Fire Company Bioretention systems/rain gardens 20,023 0.46 0.522 87 39,524 1.48 4,129 5 SF \$20,645   11 Morganville United Methodist Bioretention systems/rain gardens 11,160 0.26 0.291 49 22,029 0.83 2,800 5 SF \$14,000							,	43.6%
Morganville Independent Fire Company Bioretention systems/rain gardens 20,023 0.46 0.522 87 39,524 1.48 4,129 5 SF \$20,645   Total Site Info 20,023 0.46 0.522 87 39,524 1.48 4,129 5 SF \$20,645   Morganville United Methodist Bioretention systems/rain gardens Total Site Info 11,160 0.26 0.291 49 22,029 0.83 2,800 5 SF \$14,000 5   Robertsville Bible Church Bioretention systems/rain gardens 2,596 0.06 0.068 11 5,124 0.19 1,000 5 SF \$5,000								
Bioretention systems/rain gardens 20,023 0.46 0.522 87 39,524 1.48 4,129 5 SF \$20,645   Total Site Info 20,023 0.46 0.522 87 39,524 1.48 4,129 5 SF \$20,645   11 Morganville United Methodist Bioretention systems/rain gardens 11,160 0.26 0.291 49 22,029 0.83 2,800 5 SF \$14,000 5   12 Robertsville Bible Church Bioretention systems/rain gardens 2,596 0.06 0.068 11 5,124 0.19 1,000 5 SF \$5,000	BWATERSHED 68,05	HED 68,057 1.56 1.7	73 297 134,340	5.04 16,788			\$211,320	35.0%
Total Site Info 20,023 0.46 0.522 87 39,524 1.48 4,129 \$20,645 40   11 Morganville United Methodist Bioretention systems/rain gardens 11,160 0.26 0.291 49 22,029 0.83 2,800 5 \$\$ \$\$14,000 5 \$\$ <td>lependent Fire Company</td> <td>ire Company</td> <td></td> <td></td> <td></td> <td></td> <td></td> <td></td>	lependent Fire Company	ire Company						
Morganville United Methodist Bioretention systems/rain gardens 11,160 0.26 0.291 49 22,029 0.83 2,800 5 SF \$14,000   Total Site Info 11,160 0.26 0.291 49 22,029 0.83 2,800 5 SF \$14,000 5   Robertsville Bible Church Bioretention systems/rain gardens 2,596 0.06 0.068 11 5,124 0.19 1,000 5 SF \$5,000			22 87 39,524	1.48 4,129	5	SF	\$20,645	45.0%
Bioretention systems/rain gardens 11,160 0.26 0.291 49 22,029 0.83 2,800 5 SF \$14,000 \$11,160 \$11,160 \$0.26 \$0.291 49 22,029 \$0.83 2,800 5 SF \$14,000 \$11,160 \$11,160 \$0.26 \$0.291 49 22,029 \$0.83 2,800 5 SF \$14,000 \$11,160 \$11,160 \$0.26 \$0.291 49 22,029 \$0.83 2,800 5 SF \$14,000 \$11,000 \$14,000 \$11,000 \$14,000 \$11,000 \$11,000 \$11,000 \$11,000 \$11,000 \$11,000 \$11,000 \$11,000 \$11,000 \$11,000 \$1,000<	io 20,02	20,023 0.46 0.52	22 87 39,524	1.48 4,129			\$20,645	45.0%
Total Site Info 11,160 0.26 0.291 49 22,029 0.83 2,800 \$14,000 10   12 Robertsville Bible Church Bioretention systems/rain gardens 2,596 0.06 0.068 11 5,124 0.19 1,000 5 SF \$5,000	ited Methodist	list						
12 Robertsville Bible Church   Bioretention systems/rain gardens 2,596 0.06 0.068 11 5,124 0.19 1,000 5 SF \$5,000	systems/rain gardens $11,16$	gardens 11,160 0.26 0.29	91 49 22,029	0.83 2,800	5	SF	\$14,000	16.9%
Bioretention systems/rain gardens 2,596 0.06 0.068 11 5,124 0.19 1,000 5 SF \$5,000	io 11,16	11,160 0.26 0.29	91 49 22,029	0.83 2,800			\$14,000	16.9%
	le Church							
Derive revenuents $0.000$ $0.00$ $0.011$ $25$ $15.055$ $0.00$ $2.110$ $25.055$	systems/rain gardens 2,59	gardens 2,596 0.06 0.06	68 11 5,124	0.19 1,000	5	SF	\$5,000	9.9%
Pervious pavements 8,082 0.19 0.211 35 15,955 0.60 3,119 25 SF \$77,975	ements 8,08	8,082 0.19 0.21	11 35 15,955	0.60 3,119	25	SF	\$77,975	31.0%
Total Site Info 10,678 0.25 0.278 47 21,079 0.79 4,119 \$82,975	io 10,67	10,678 0.25 0.27	78 47 21,079	0.79 4,119			\$82,975	40.9%
13 <b>Robertsville Bible Parish</b>	le Parish							
Bioretention systems/rain gardens 5,420 0.12 0.141 24 10,696 0.40 1,350 5 SF \$6,750	systems/rain gardens 5,42	gardens 5,420 0.12 0.14	41 24 10,696	0.40 1,350	5	SF	\$6,750	19.0%
Pervious pavements   7,840   0.18   0.204   34   15,476   0.58   1,700   25   SF   \$42,500	ements 7,840	7,840 0.18 0.20	04 34 15,476	0.58 1,700	25	SF	\$42,500	27.4%
Total Site Info 13,260 0.30 0.345 58 26,172 0.98 3,050 \$49,250	io 13,26	13,260 0.30 0.34	45 58 26,172	0.98 3,050			\$49,250	46.4%
14 US Post Office: Route 79	Route 79							
Bioretention systems/rain gardens 950 0.02 0.025 4 1,877 0.07 250 5 SF \$1,250	systems/rain gardens 950	gardens 950 0.02 0.02	25 4 1,877	0.07 250	5	SF	\$1,250	7.3%
I ,		3,174 0.07 0.08	83 14 6,268	0.24 700	25	SF	\$17,500	24.4%
Total Site Info 4,124 0.09 0.107 18 8,145 0.31 950 \$18,750 5	io 4,124	4,124 0.09 0.10	07 18 8,145	0.31 950			\$18,750	31.7%

					1 1				<b>T</b>			,
		Potential Ma	nagement Area			Max Volume	Peak Discharge	~				
				Recharge	TSS Removal	Reduction	Reduction	Size of	Unit		Total	I.C.
	Subwatershed/Site Name/Total Site Info/GI Practice		Area	Potential	Potential	Potential	Potential	BMP	Cost	Unit	Cost	Treated
		(SF)	(ac)	(Mgal/yr)	(lbs/yr)	(gal/storm)	(cfs)	(SF)	(\$)		(\$)	%
15	US Post Office: Tennent Rd											
	Bioretention systems/rain gardens	3,560	0.08	0.093	16	7,024	0.26	890	5	SF	\$4,450	21.9%
	Pervious pavements	5,252	0.12	0.137	23	10,367	0.39	850	25	SF	\$21,250	32.3%
	Total Site Info	8,812	0.20	0.230	38	17,391	0.65	1,740			\$25,700	54.2%
						,		,				
	MATAWAN CREEK SUBWATERSHED	33,817	0.78	0.881	148	66,751	2.50	6,100			\$138,500	28.5%
16	Commercial Complex											
	Bioretention systems/rain gardens	3,817	0.09	0.099	17	7,532	0.28	700	5	SF	\$3,500	3.2%
	Pervious pavements	30,000	0.69	0.782	131	59,219	2.22	5,400	25	SF	\$135,000	25.3%
	Total Site Info	33,817	0.78	0.881	148	66,751	2.50	6,100			\$138,500	28.5%
	MCGELLAIRDS BROOK SUBWATERSHED	284,587	6.53	7.415	1,241	561,771	21.09	53,641			\$573,765	24.5%
17	Congregation Ohev Shalom: Chai Building											
	Bioretention systems/rain gardens	107,803	2.47	2.809	470	212,799	7.99	17,516	5	SF	\$87,580	59.4%
	Total Site Info	107,803	2.47	2.809	470	212,799	7.99	17,516			\$87,580	59.4%
18	Marlboro Free Public Library											
	Bioretention systems/rain gardens	37,919	0.87	0.988	165	74,852	2.81	9,031	5	SF	\$45,155	59.5%
	Total Site Info	37,919	0.87	0.988	165	74,852	2.81	9,031			\$45,155	59.5%
19	Marlboro Municipal Court & DPW											
17	Bioretention systems/rain gardens	24,953	0.57	0.650	109	49,256	1.85	6,116	5	SF	\$30,580	6.0%
	Total Site Info	24,953	0.57	0.650	109	49,256	1.85	6,116	U		\$ <b>30,580</b>	6.0%
		,				,		,			. ,	
20	Marlboro Recreation Center											
	Bioretention systems/rain gardens	4,600	0.11	0.120	20	9,081	0.34	1,150	5	SF	\$5,750	2.4%
	Pervious pavements	64,923	1.49	1.692	283	128,155	4.81	10,378	25	SF	\$259,450	34.1%
	Total Site Info	69,523	1.60	1.811	303	137,236	5.15	11,528			\$265,200	36.5%
21	Solomon Schechter Day School											
	Bioretention systems/rain gardens	5,220	0.12	0.136	23	10,307	0.39	1,300	5	SF	\$6,500	5.8%
	Pervious pavements	12,448	0.29	0.324	54	24,572	0.92	1,900	25	SF	\$47,500	12.0%
	Total Site Info	17,668	0.41	0.460	77	34,879	1.31	3,200			\$54,000	17.9%

Γ		Potential Ma	nagement Area			Max Volume	Peak Discharge					
	i			Recharge	TSS Removal	Reduction	Reduction	Size of	Unit		Total	I.C.
5	Subwatershed/Site Name/Total Site Info/GI Practice	Area	Area	Potential	Potential	Potential	Potential	BMP	Cost	Unit	Cost	Treated
		(SF)	(ac)	(Mgal/yr)	(lbs/yr)	(gal/storm)	(cfs)	(SF)	(\$)		(\$)	%
1	US Post Office: Main Street Complex											
	Bioretention systems/rain gardens	13,000	0.30	0.339	57	25,664	0.96	3,250	5	SF	\$16,250	5.9%
	Pervious pavements	13,721	0.31	0.358	60	27,085	1.02	3,000	25	SF	\$75,000	7.6%
	Total Site Info	26,721	0.61	0.696	117	52,749	1.98	6,250			\$91,250	13.6%