

STRUCTURE





New Jersey Agricultural Experiment Station

Bernards Twp

Basking Ridge

GRE

### ACKNOWLEDGEMENTS

This document has been prepared by the Rutgers Cooperative Extension Water Resources Program, with funding and direction from the New Jersey Highlands Water Protection and Planning Council and the New Jersey Agricultural Experiment Station, to highlight green infrastructure opportunities within Bernardsville Borough. We would like to thank the New Jersey Highlands Water Protection and Planning Council, the New Jersey Agricultural Experiment Station, and Bernardsville Borough for their input and support in creating this document.



# **TABLE OF CONTENTS**

4	Glossary Of Terms
7	Introduction
19	Green Infrastructure Practices
35	Green Infrastructure in Bernardsville Borough
79	Appendix A: Community Engagement & Education
83	Appendix B: Maintenance Procedures

### **GLOSSARY OF GREEN INFRASTRUCTURE** TERMINOLOGY

-
1

**BEST MANAGEMENT PRACTICE (BMP)** 

Activities or structural improvements that help reduce the quantity and improve the quality of stormwater runoff



3

COMBINED SEWER OVERFLOW (CSO)

**COMBINED SEWER SYSTEM (CSS)** 

During wet weather events, stormwater flows can exceed the capacity of the combined sewer system and/or the sewage treatment plant causing an overflow of a slurry of untreated wastewater and stormwater to local waterways.

A wastewater collection system designed to carry sanitary sewage (consisting of domestic, commercial, and industrial wastewater) and stormwater (surface drainage from rainfall or snowmelt) in a single pipe to a treatment facility

4

**CONNECTED IMPERVIOUS SURFACE** 

When stormwater runoff flows directly from an impervious surface to a local waterway or a sewer system, the impervious surface is considered "connected" or "directly connected."

5

DISCONNECTED IMPERVIOUS SURFACE

When stormwater runoff flows from an impervious surface onto a pervious surface or into a green infrastructure practice prior to entering a local waterway or a sewer system, the impervious surface is considered "disconnected." 6

8

9

10

GREEN INFRASTRUCTURE PRACTICE

A stormwater management practice that captures, filters, absorbs, and/or reuses stormwater to help restore the natural water cycle by reducing stormwater runoff, promoting infiltration, and/or enhancing evapotranspiration

IMPERVIOUS COVER ASSESSMENT (ICA)

Readily available land use/land cover data from the New Jersey geographic information system (GIS) database are used to determine the percentage of impervious cover in municipalities by subwatershed. The ICA includes calculations of stormwater runoff volumes associated with impervious surfaces.

IMPERVIOUS COVER REDUCTION ACTION PLAN (RAP)

IMPERVIOUS SURFACE

A plan that identifies opportunities to retrofit specific sites with green infrastructure practices to reduce the impacts of stormwater runoff from impervious surfaces

Any surface that has been covered with a layer of material so that it is highly resistant to infiltration by water (e.g., paved roadways, paved parking areas, and building roofs)

LONG-TERM CONTROL PLAN (LTCP)

A systemwide evaluation of the sewage infrastructure and the hydraulic relationship between sewers, precipitation, treatment capacity, and overflows; it identifies measures needed to eliminate or reduce the occurrence of CSOs

LOW IMPACT DEVELOPMENT (LID)

A land planning and engineering design approach that emphasizes conservation and use of on-site natural features to manage stormwater runoff and protect water quality



MUNICIPAL SEPARATE STORM SEWER SYSTEM (MS4) A conveyance or system of conveyances (including roads with drainage systems, municipal streets, catch basins, curbs, gutters, ditches, man-made channels, or storm drains) that transports stormwater runoff to local waterways or stormwater facilities such as a detention basin



#### **NONPOINT SOURCE (NPS) POLLUTION**

"Nonpoint source pollution" is also called "people pollution." It is the pollution that comes from our everyday lives. It is the fertilizers that wash off farms and lawns. It is the pet waste that washes into streams. It is the sediment (or soil) that erodes from the land into local waterways. It is the oil and grease that comes from parking lots. Finally, it is the pollutants such as nitrogen, phosphorus, and heavy metals that settle out of the atmosphere onto roads and rooftops. When it rains, stormwater runoff carries nonpoint source pollution and may ultimately wash it into waterways.







#### STORMWATER RUNOFF

Any surface that allows water to pass through it (e.g., lawn area)

The water from rain or melting snows that can become "runoff" flowing over the ground surface and returning to lakes and streams

## **INTRODUCTION**

By using cost-effective green infrastructure practices, Bernardsville Borough can begin to reduce the negative impacts of stormwater runoff and decrease the pressure on local infrastructure and waterways. This feasibility study is intended to be used as a guide for the community of Bernardsville Borough to begin implementing green infrastructure practices while demonstrating to residents and local leaders the benefits of and opportunities for better managing stormwater runoff.

For Bernardsville Borough, potential green infrastructure projects have been identified. Each project has been classified as a mitigation opportunity for recharge potential, total suspended solids removal, and stormwater peak reduction. For each proposed green infrastructure practice, detailed green infrastructure information sheets provide an estimate of gallons of stormwater captured and treated per year. Additionally, concept designs for three of the potential green infrastructure projects have been developed. These concept designs provide an aerial photograph of the site and details of the proposed green infrastructure practices. Lastly, Appendix A of this document offers information about community engagement opportunities related to green infrastructure, while Appendix B provides maintenance guidelines for green infrastructure practices.





Rutgers University professor, Tobiah Horton, reviews a rain garden design with a homeowner.





Green infrastructure is an approach to stormwater management that is cost-effective, sustainable, and environmentally friendly. Green infrastructure projects capture, filter, absorb, and reuse stormwater to maintain or mimic natural systems and to treat runoff as a resource. As a general principle, green infrastructure practices use soil and vegetation to recycle stormwater runoff through infiltration and evapotranspiration. When used as components of a stormwater management system, green infrastructure practices such as bioretention, green roofs, porous pavement, rain gardens, and vegetated swales can produce a variety of environmental benefits. In addition to effectively retaining and infiltrating rainfall, these technologies can simultaneously help filter air pollutants, reduce energy demands, mitigate urban heat islands, and sequester carbon while also providing communities with aesthetic and natural resource benefits (USEPA, 2013).



Rain barrel workshop participants



### WHAT IS **STORMWATER?**

When rainfall hits the ground, it can soak into the ground or flow across the surface. When rainfall flows across a surface, it is called "stormwater" runoff. Pervious surfaces allow stormwater to readily soak into the soil and recharge groundwater. An impervious surface can be any material that has been placed over soil that prevents water from soaking into the ground. Impervious surfaces include paved roadways, parking lots, sidewalks, and rooftops. As impervious areas increase, so does the amount of stormwater runoff. New Jersey has many problems due to stormwater runoff from impervious surfaces, including:

- POLLUTION: According to the 2010 New Jersey Water Quality Assessment Report, 90% of the assessed waters in New Jersey are impaired. Urban-related stormwater runoff is listed as the most probable source of impairment (USEPA, 2013). As stormwater flows over the ground, it picks up pollutants, including animal waste, excess fertilizers, pesticides, and other toxic substances. These pollutants are carried to waterways.
- FLOODING: Over the past decade, the state has seen an increase in flooding. Communities around the state have been affected by these floods. The amount of damage caused has increased greatly with this trend, costing billions of dollars over this time span.
- EROSION: Increased stormwater runoff causes an increase in stream velocity. The increased velocity after storm events erodes stream banks and shorelines, degrading water quality. This erosion can damage local roads and bridges and cause harm to wildlife.



Stormwater catch basin





To protect and repair our waterways, reduce flooding, and stop erosion, stormwater runoff has to be better managed. Impervious surfaces need to be disconnected with green infrastructure to prevent stormwater runoff from flowing directly into New Jersey's waterways. Disconnection redirects runoff from paving and rooftops to pervious areas in the landscape.

### WHY ARE IMPERVIOUS SURFACES IMPORTANT?

The primary cause of the pollution, flooding, and erosion problems is the quantity of impervious surfaces draining directly to local waterways. New Jersey is one of the most developed states in the country. Currently, the state has the highest percent of impervious cover in the country at 12.1% of its total area (Nowak & Greenfield, 2012). Many of these impervious surfaces are directly connected to local waterways (i.e., every drop of rain that lands on these impervious surfaces ends up in a local river, lake, or bay without any chance of being treated or soaking into the ground).

The literature suggests a link between impervious cover and stream ecosystem impairment (Schueler, 1994; Arnold and Gibbons, 1996; May et al., 1997). Impervious cover may be linked to the quality of lakes, reservoirs, estuaries, and aquifers (Caraco et al., 1998), and the amount of impervious cover in a watershed can be used to project the current and future quality of streams. Based on the scientific literature, Caraco et al. (1998) classified urbanizing streams into the following three categories: sensitive streams, impacted streams, and non-supporting streams. Schueler (1994, 2004) developed an impervious cover model that classified "sensitive streams" as typically having a watershed impervious surface cover from 0-10%. "Impacted streams" have a watershed impervious cover ranging from 11-25% and typically show clear signs of degradation from urbanization. "Non-supporting streams" have a watershed impervious cover of greater than 25%; at this high level of impervious cover, streams are simply conduits for stormwater flow and no longer support a diverse stream community. Schueler et al. (2009) reformulated the impervious cover model based upon new research that had been conducted. This new analysis determined that stream degradation was first detected at 2 to 15% impervious cover. The updated impervious cover model recognizes the wide variability of stream degradation at impervious cover below 10%. The updated model also moves away from having a fixed line between stream quality classifications. For example, 5 to 10% impervious cover is included for the transition from sensitive to impacted, 20 to 25% impervious cover for the transition from impacted to non-supporting, and 60 to 70% impervious cover for the transition from non-supporting to urban drainage.



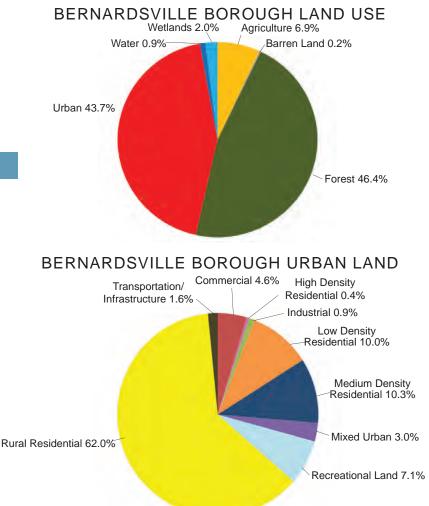
## **BERNARDSVILLE BOROUGH**

Bernardsville Borough is located in Somerset County. The municipality covers an area totaling about 12.98 square miles and has a population of 7,707 according to the 2010 US Census. Bernardsville Borough shares its northern border with Harding Township, Mendham Borough, Mendham Townhip and eastern border with Bernards Township. To the south is the community of Far Hills, and to the west is the community of Peapack-Gladstone. In the event of a heavy storm, much of the municipality's runoff travels into nearby waterbodies untreated. By evaluating the feasibility of green infrastructure, Bernardsville Borough can identify cost-effective ways to help mitigate water quality and local flooding issues.

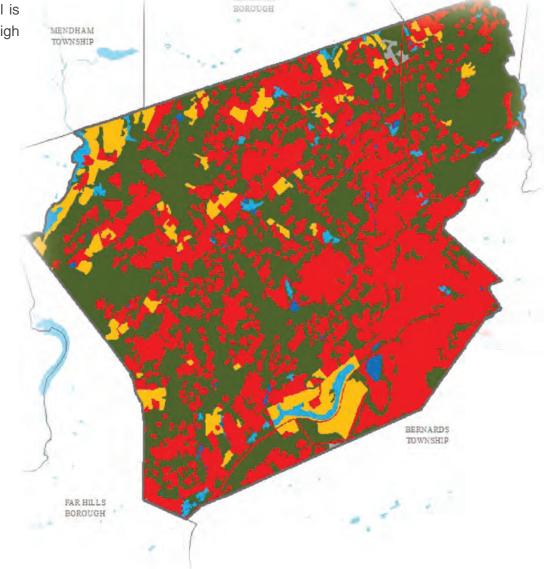


# LAND USE IN BERNARDSVILLE BOROUGH

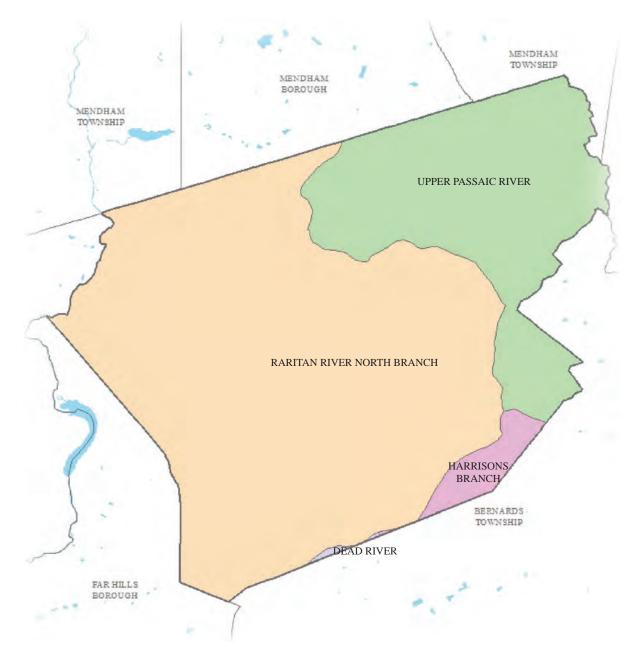
Bernardsville Borough is dominated by forest land uses. A total of 43.7% of the municipality's land use is classified as urban. Of the urban land in Bernardsville Borough, rural residential is the dominant land use. Urban land uses tend to have a high percentage of impervious surfaces.



#### BERNARDSVILLE BOROUGH LAND USE



# **BERNARDSVILLE BOROUGH SUBWATERSHEDS**



### **IMPERVIOUS COVER ANALYSIS**

The first step to reducing the impacts from impervious surfaces is to conduct an impervious cover assessment. This assessment can be completed on different scales: individual lot, municipality, or watershed. Impervious surfaces need to be identified for stormwater management.

The New Jersey Department of Environmental Protection's (NJDEP) 2015 land use/land cover geographical information system (GIS) data layer categorizes Bernardsville Borough into many unique land use areas, assigning a percent impervious cover for each delineated area. These impervious cover values are used to estimate the impervious coverage for Bernardsville Borough. Based upon the 2015 NJDEP land use/land cover data, approximately 8.0% of Bernardsville Borough has impervious cover.

<image>



Water resources are typically managed on a watershed/ subwatershed basis; therefore an impervious cover analysis has been performed for each subwatershed within Bernardsville Borough (Table 1). On a subwatershed basis, impervious cover ranges from 7.2% in the Raritan River North Branch subwatershed to 21.7% in the Harrisons Brook subwatershed. Evaluating impervious cover on a subwatershed basis allows the municipality to focus impervious cover reduction or disconnection efforts in the subwatersheds where frequent flooding occurs.

Subwatershed	Total Area	Land Use Area	Water Area	Impervious Cover	
	(ac)	(ac)	(ac)	(ac)	(%)
Dead River	10.7	10.74	0.00	1.4	12.9%
Harrisons Brook	216.7	216.7	0.00	47.0	21.7%
Raritan River North Branch	5,752.0	5,697.7	54.3	411.5	7.2%
Upper Passaic River	2,285.2	2,268.6	16.6	198.8	8.8%
Total	8,264.6	8,193.77	70.9	658.70	8.0%

# TABLE 1. IMPERVIOUS COVER ANALYSIS BY SUBWATERSHED FORBERNARDSVILLE BOROUGH

# TABLE 2. STORMWATER RUNOFF VOLUMES FROM IMPERVIOUSSURFACES BY SUBWATERSHED IN BERNARDSVILLE BOROUGH

Subwatershed	Total Runoff Volume for the 1.25" NJ Water Quality Storm (Mgal)	Total Runoff Volume for the NJ Annual Rainfall of 44" (Mgal)	Total Runoff Volume for the 2-year Design Storm (3.34") (Mgal)	Total Runoff Volume for the 10-year Design Storm (5.01") (Mgal)	Total Runoff Volume for the 100 Year Design Storm(8.21") (Mgal)
Dead River	0.0	1.7	0.1	0.2	0.3
Harrisons Brook	1.6	56.1	4.2	6.4	10.5
Raritan River North Branch	14.0	491.6	36.9	55.9	91.6
Upper Passaic River	6.7	237.6	17.8	27.0	44.3
Total	22.4	787.0	59.0	89.4	146.7

In developed landscapes, stormwater runoff from parking lots, driveways, sidewalks, and rooftops flows to drainage pipes that feed the sewer system. The cumulative effect of these impervious surfaces and thousands of connected downspouts reduces the amount of water that can infiltrate into soils and greatly increases the volume and rate of runoff that flows to waterways.

Stormwater runoff volumes (specific to Bernardsville Borough, Somerset County) associated with impervious surfaces have been calculated for the following storms: the New Jersey water quality design storm of 1.25 inches of rain, an annual rainfall of 44 inches, the 2-year design storm (3.34 inches of rain), the 10-year design storm (5.01 inches of rain), and the 100-year design storm (8.21 inches of rain). These runoff volumes are summarized in Table 2. A substantial amount of rainwater drains from impervious surfaces in Bernardsville Borough. For example, if the stormwater runoff from one water quality storm (1.25 inches of rain) in the Raritan River North Branch subwatershed was harvested and purified, it could supply water to 128 homes for a year (assuming 300 gallons per day per home).

### WHAT CAN WE DO ABOUT IMPERVIOUS SURFACES?

Once impervious surfaces have been identified, there are three steps to better manage these surfaces through green infrastructure practices.

Eliminate surfaces that are not necessary. One method to reduce impervious cover is to "depave." Depaving is the act of removing paved impervious surfaces and replacing them with pervious soil and vegetation that will allow for the infiltration of rainwater. Depaving leads to the recreation of natural areas that will help reduce flooding, increase wildlife habitat, and positively enhance water quality as well as beautify neighborhoods.

Reduce or convert impervious surfaces. There may be surfaces that are required to be hardened, such as roadways or parking lots, but could be made smaller and still be functional. A parking lot that has two-way cart ways could be converted to one-way cart ways. There also are permeable paving materials such as porous asphalt, pervious concrete, or permeable paving stones that could be substituted for impermeable paving materials.

Disconnect impervious surfaces from flowing directly to local waterways. There are many ways to capture, treat, and infiltrate stormwater runoff from impervious surfaces. Opportunities also exist to harvest rainwater for non-potable uses such as water gardens.







3

















# **GREEN INFRASTRUCTURE PRACTICES**

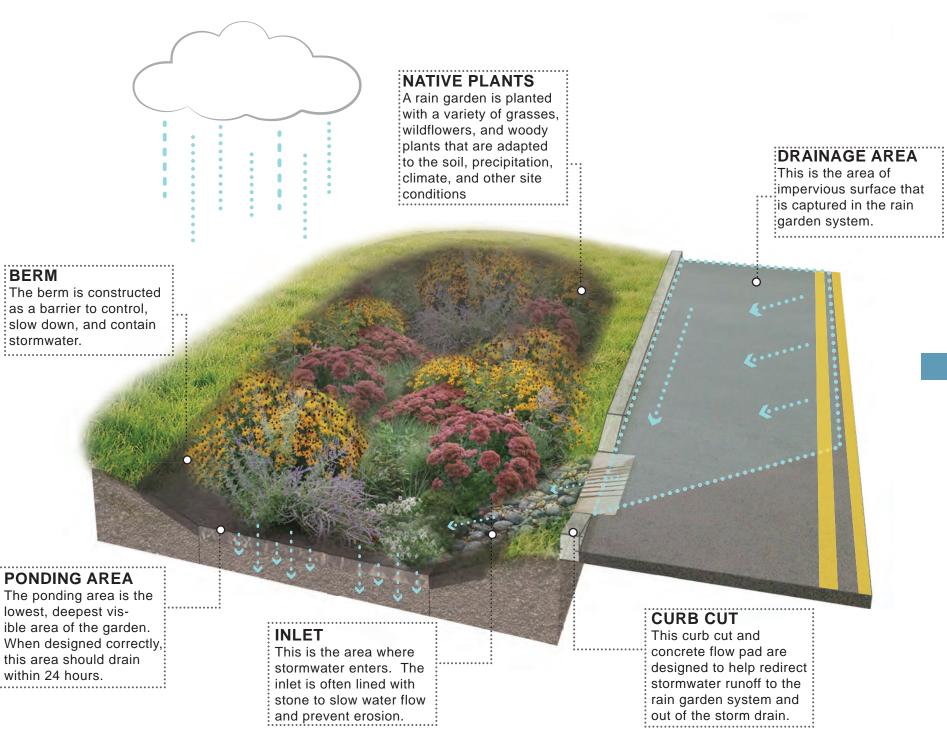
### **BIORETENTION SYSTEMS**

A rain garden, or bioretention system, is a landscaped, shallow depression that captures, filters, and infiltrates stormwater runoff. The rain garden removes nonpoint source pollutants from stormwater runoff while recharging groundwater. A rain garden serves as a functional system to capture, filter, and infiltrate stormwater runoff at the source while being aesthetically pleasing. Rain gardens are an important tool for communities and neighborhoods to create diverse, attractive landscapes while protecting the health of the natural environment. Rain gardens can also be installed in areas that do not infiltrate by incorporating an underdrain system.

Rain gardens can be implemented throughout communities to begin the process of re-establishing the natural function of the land. Rain gardens offer one of the quickest and easiest methods to reduce runoff and help protect our water resources. Beyond the aesthetic and ecological benefits, rain gardens encourage environmental stewardship and community pride.







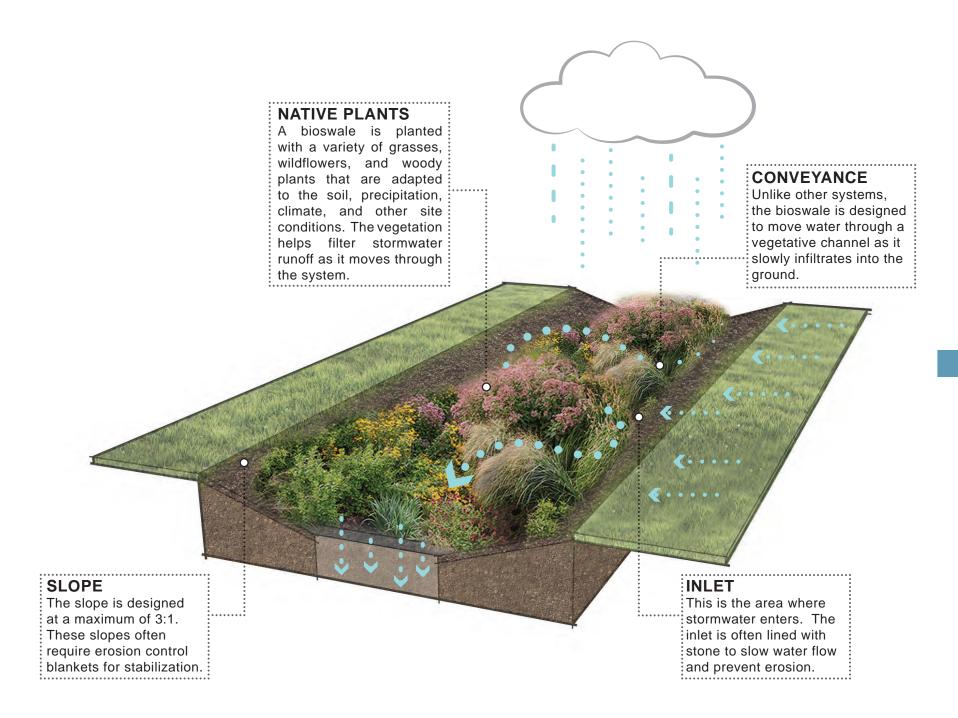
### **BIOSWALES**

Bioswales are landscape features that convey stormwater from one location to another while removing pollutants and allowing water to infiltrate. Bioswales are often designed for larger scale sites where water needs time to move and slowly infiltrate into the groundwater.

Much like the rain garden systems, bioswales can also be designed with an underdrain pipe that allows excess water to discharge to the nearest catch basin or existing stormwater system.







### **RAINWATER HARVESTING SYSTEMS**

These systems capture rainwater, mainly from rooftops, in cisterns or rain barrels. The water can then be used for watering gardens, washing vehicles, or for other non-potable uses.

Rainwater harvesting systems come in all shapes and sizes. These systems are good for harvesting rainwater in the spring, summer, and fall but must be winterized during the colder months. Cisterns are winterized, and then their water source is redirected from the cistern back to the original discharge area.





#### DRAINAGE AREA

This is the area of impervious surface that is captured in the rainwater harvesting system. In this case, it is a structure rooftop.

#### FIRST FLUSH DIVERTER

This mechanism is installed to by-pass the first several gallons of runoff, which tend to be the dirtiest water, before it enters the tank.

0

#### **GUTTER** This captures runoff from the rooftop

 $\cap$ 

from the rooftop and diverts it to the rainwater harvesting system.

#### **CISTERN TANK**

This tank is designed in different sizes to accommodate the runoff from a designated drainage area.

#### SPIGOT

. . . . . . . . . . . . . .

A spigot is installed near the base of the cistern tank to allow water to be removed for use without an electronic pump system.

#### SEDIMENT

Sediment and other pollutants that enter the tank will settle to the bottom.

#### OVERFLOW

This mechanism is designed to act as a discharge for the water when the cistern is full or when it is winterized.

### **PERMEABLE PAVEMENTS**

These surfaces include pervious concrete, porous asphalt, interlocking concrete pavers, and grid pavers. Pervious concrete and porous asphalt are the most common of the permeable surfaces. They are similar to regular concrete and asphalt but without the fine materials. This allows water to quickly pass through the material into an underlying layered system of stone that holds the water, allowing it to infiltrate into the underlying uncompacted soil. They have an underlying stone layer to store stormwater runoff and allow it to slowly seep into the ground.

By installing an underdrain system, these systems can be used in areas where infiltration is limited. The permeable pavement system will still filter pollutants and provide storage but will not infiltrate the runoff.





#### POROUS ASPHALT

It is common to design porous asphalt in the parking stalls of a parking lot. This saves money and reduces wear.

Ò

#### DRAINAGE AREA

The drainage area of the porous asphalt system is the conventional asphalt cartway and the porous asphalt in the parking spaces. Runoff from the conventional asphalt flows into the porous asphalt parking spaces.

#### SUBGRADE

Porous pavements are unique because of their subgrade structure. This structure includes a layer of choker course, filter course, and soil.

#### UNDERDRAIN

Systems with low infiltration rates due to soil composition are often designed with an underdrain system to discharge the water.

#### ASPHALT

This system is often designed with conventional asphalt in areas of high traffic to prevent any damage to the system.

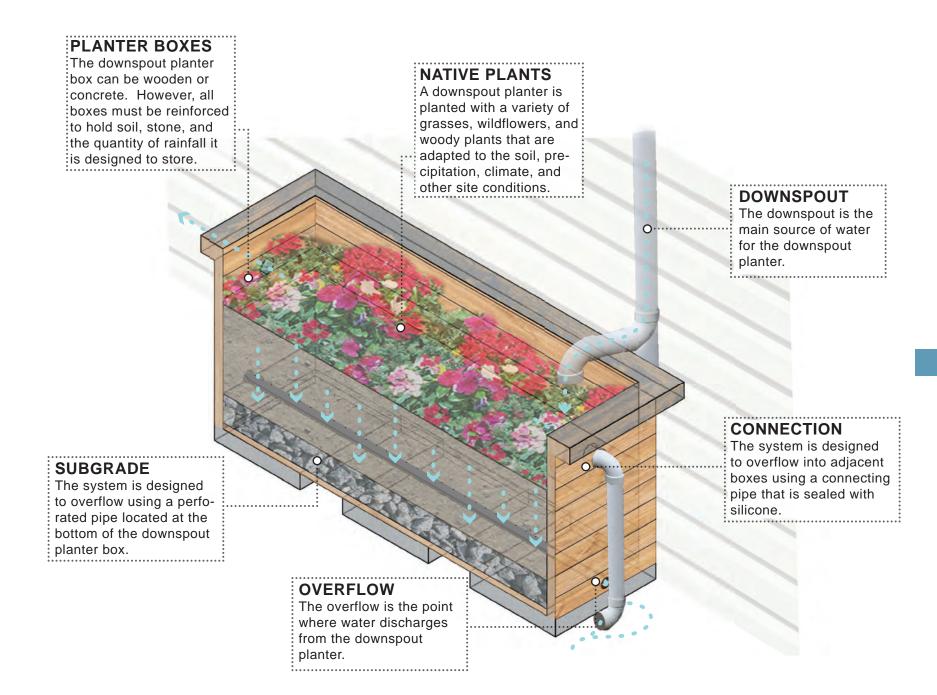
## **DOWNSPOUT PLANTER BOXES**

Downspout planter boxes are wooden or concrete boxes with plants installed at the base of the downspout that provide an opportunity to beneficially reuse rooftop runoff. Although small, these systems have some capacity to store rooftop runoff during rainfall events and release it slowly back into the storm sewer system through an overflow.

Most often, downspout planter boxes are a reliable green infrastructure practice used to provide some rainfall storage and aesthetic value for property.







### **STORMWATER PLANTERS**

Stormwater planters are vegetated structures that are built into the sidewalk to intercept stormwater runoff from the roadway or sidewalk. Stormwater planters, like rain gardens, are a type of bioretention system. This means many of these planters are designed to allow the water to infiltrate into the ground. However, some are designed simply to filter the water and convey it back into the storm sewer system via an underdrain system.





#### NATIVE PLANTS

A stormwater planter is planted with a variety of grasses, wildflowers, and woody plants that are adapted to the soil, precipitation, climate, and other site conditions.

### CURB CUT

This curb cut and concrete flow pad are designed to help redirect stormwater runoff to the rain garden system and out of the storm drain.

#### **CONCRETE WALL**

Concrete walls are installed to match the existing curb. These walls create the frame for the stormwater planter and continue to function as a curb.

#### INLET

This is the area where stormwater enters. The inlet is often lined with stone to slow water flow and prevent erosion.

#### SUBGRADE

Stormwater planter systems are unique because of their subgrade structure. This structure is layered with bioretention media, choker course, compact aggregate, and soil separation fabric.

### **TREE FILTER BOXES**

Tree filter boxes can be pre-manufactured concrete boxes or enhanced tree pits that contain a special soil mix and are planted with a tree or shrub. They filter stormwater runoff but provide little storage capacity. They are typically designed to quickly filter stormwater and then discharge it to the local storm sewer system.

Often tree filter boxes are incorporated into streetscape systems that include an underlying stormwater system which connects several boxes (as shown on the next page). This is also coupled with pervious concrete to increase the storage capacity for rainwater into the system.





### PERVIOUS CONCRETE

Pervious concrete is installed to act as an additional storage system to increase the stormwater capacity treated by the system.

#### **UNDERDRAIN** Systems with low infiltration rates due to soil composition are often designed with an

0

## underdrain system to discharge the water.

### ASPHALT

IIIIII AN CONTRACT

This system is often designed with conventional asphalt in areas of high traffic to prevent any damage to the system.

0









# GREEN INFRASTRUCTURE IN BERNARDSVILLE BOROUGH

Land Cover	Total Phosphorus (Ibs/acre/yr)	Total Nitrogen (Ibs/acre/yr)	Total Suspended Solids (Ibs/acre/yr)
High, Medium Density Residential	1.4	15	140
Low Density, Rural Residential	0.6	5	100
Commercial	2.1	22	200
Industrial	1.5	16	200
Urban, Mixed Urban, Other Urban	1.0	10	120
Agriculture	1.3	10	300
Forest, Water, Wetlands	0.1	3	40
Barrenland/ Transitional Area	0.5	5	60

TABLE 1. AERIAL LOADING COEFFICIENTS



## SITE SELECTION & METHODOLOGY

A collection of sites has been identified in Bernardsville Borough based on site visibility, feasibility, cost-effectiveness, and potential partnerships. The RCE Water Resources Program uses a "look here first" method to identify the most accessible and visible sites. These sites include: schools, churches, libraries, municipal buildings, public works, firehouses, post offices, social clubs such as the Elks or Moose lodge, and parks/recreational fields. These sites often have large amounts of impervious cover and typically are relatively easy to engage in implementing green infrastructure practices. Sites are selected based on their feasibility or the ability to get the project in the ground. This criteria is based on property ownership and ability to do maintenance. In addition, potential partnerships related to the site help make a project feasible.

Initially, aerial imagery was used to identify potential project sites that contain extensive impervious cover. Field visits were then conducted at each of these potential project sites to determine if a viable option exists to reduce impervious cover or to disconnect impervious surfaces from draining directly to the local waterway or storm sewer system. During the site visit, appropriate green infrastructure practices for the site were determined.

For each potential project site, specific aerial loading coefficients for commercial land use were used to determine the annual runoff loads for total phosphorus (TP), total nitrogen (TN), and total suspended solids (TSS) from impervious surfaces (Table 1). These are the same aerial loading coefficients that NJDEP uses to develop total maximum daily loads (TMDLs) for impaired waterways of the state. The percentage of impervious cover for each site was extracted from the 2015 NJDEP land use/land cover database.

For impervious areas, runoff volumes were determined for the water quality design storm (1.25 inches of rain over two hours) and for the annual rainfall total of 44 inches.

Preliminary soil assessments were conducted for each potential project site identified in Bernardsville Borough using the United States Department of Agriculture Natural Resources Conservation Service Web Soil Survey, which utilizes regional and statewide soil data to predict soil types in an area.

For each potential project site, drainage areas were determined for each of the green infrastructure practices proposed at the site. These green infrastructure practices were designed to manage the 2-year design storm, enabling these practices to capture 95% of the annual rainfall. Runoff volumes were calculated for each proposed green infrastructure practice. The reduction in TSS loading was calculated for each drainage area for each proposed green infrastructure practice using the aerial loading coefficients in Table 1. The maximum volume reduction in stormwater runoff for each green infrastructure practice for a storm was determined by calculating the volume of runoff captured from the 2-year design storm. For each green infrastructure practice, peak discharge reduction potential was determined through hydrologic modeling in HydroCAD. For each green infrastructure practice, a cost estimate is provided. These costs are based upon the square footage of the green infrastructure practice and the real cost of green infrastructure practice implementation in New Jersey.

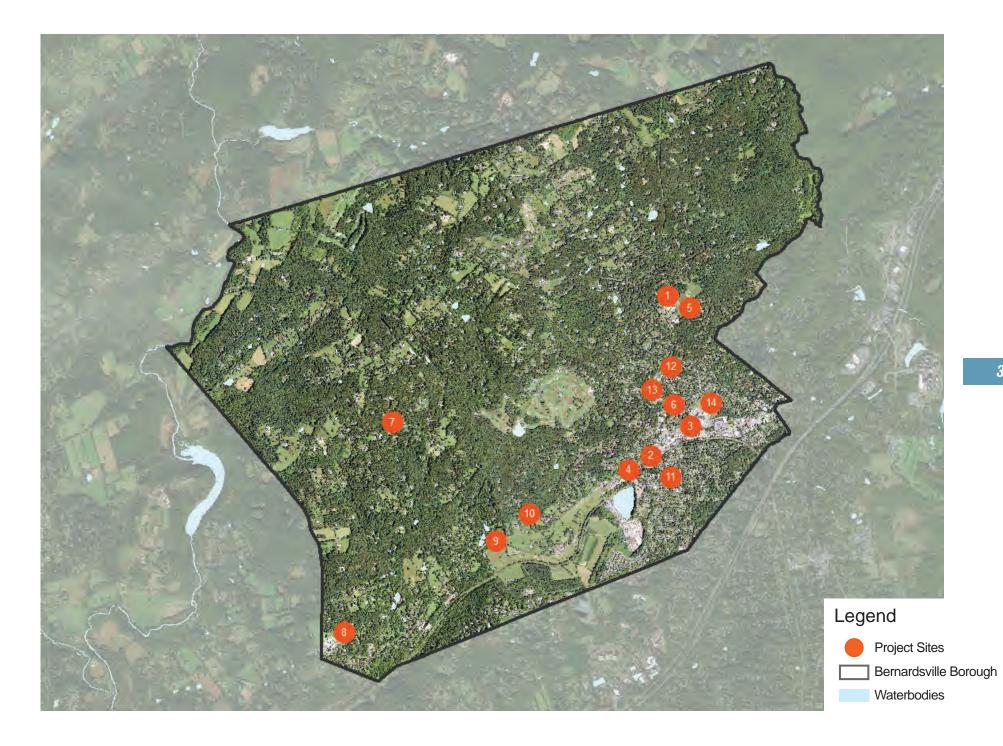




# **POTENTIAL PROJECT SITES** WITHIN STUDY AREA

Site	Name	Address	Page #
1	Bedwell Elementary School	141 Seney Drive, Bernardsville, NJ 07924	40
2	Bernardsville Fire Company	118 Mine Brook Road, Bernardsville, NJ 07924	42
3	Bernardsville Library	1 Anderson Hill Road, Bernardsville, NJ 07924	44
4	Bernardsville Municipal Court & Nervine Park	166 Mine Brook Road, Bernardsville, NJ 07924	46
5	Bernardsville Municipal Pool	141 Seney Drive, Bernardsville, NJ 07924	50
6	Bernardsville School of Music*	75 Claremont Road #101, Bernardsville, NJ 07924	52
7	Church of Saint John of the Mountain	370 Mount Harmony Road, Bernardsville, NJ 07924	56
8	Far Hills Country Day School*	697 US-202, Far Hills, NJ 07931	58
9	First Church of Christ, Scientist	11 Meeker Road, Bernardsville, NJ 07924	62
10	Good Shepherd Church	321 Mine Brook Road, Bernardsville, NJ 07924	64
11	Sacred Heart Chapel	47 Bernards Avenue, Bernardsville, NJ 07924	66
12	School of Saint Elizabeth*	30 Seney Drive, Bernardsville, NJ 07924	68
13	Saint Bernard's Church	88 Claremont Road, Bernardsville, NJ 07924	72
14	Bernards High School & Somerset Hills School District	25 Olcott Avenue, Bernardsville, NJ 07924	74

\* Contains a concept design







bioretention system pervious pavement rainwater harvesting 23 drainage area [] property line 2015 Aerial: NJOIT, OGIS



# **BEDWELL ELEMENTARY SCHOOL**

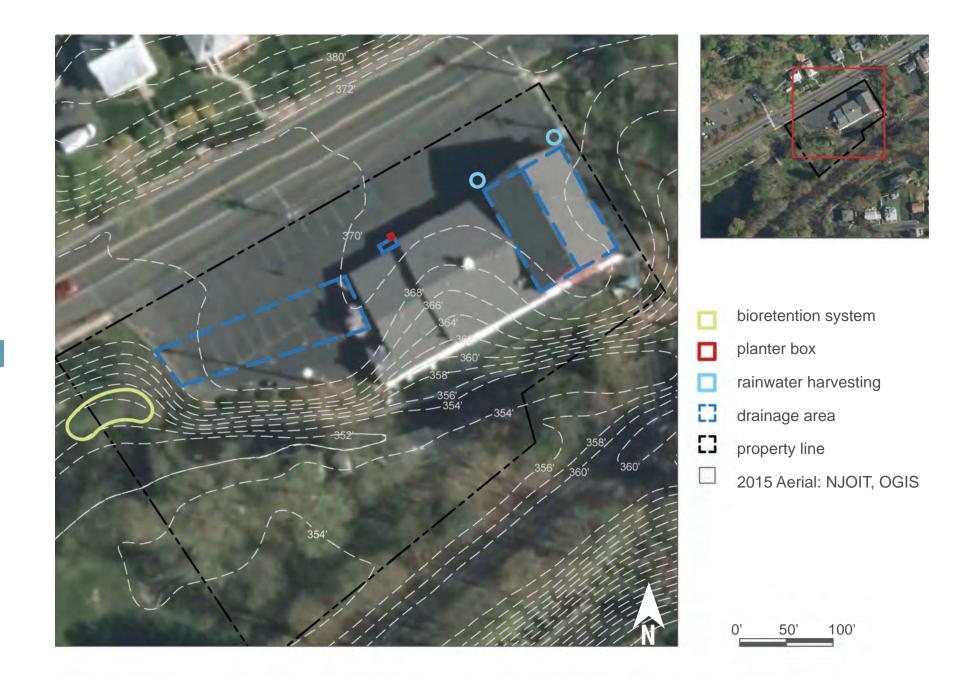
141 Seney Drive Bernardsville, NJ 07924



Rain gardens can be installed in parking lot islands to capture, treat, and infiltrate stormwater runoff from the parking lot. A section of parking spaces can be converted to porous asphalt to capture and infiltrate runoff from the parking lot as well. A rain barrel can be installed at the small greenhouse in the courtyard to capture runoff to be reused for watering the garden. A preliminary soil assessment suggests that more soil testing would be required before determining the soil's suitability for green infrastructure.

Impervious C	Impervious Cover		oads from Im over (lbs/yr)		Runoff Volume from Impervious Cover (Mgal)			
%	sq. ft.	TP TN TSS For the 1.25" Water Qua Storm		uality	uality For an Annual Rainfall of 44"			
52	357,822	17.3	17.3 180.7 1,642.9 0.279				9.81	
Recommended Infrastructure Practices	Recharge Potential (Mgal/yr)	TSS Removal Potential (lbs/yr)	Maximum Volume Reduction Potential (gal/storm)		Peak Discharge Reduction Potential (cu. ft./second)	Estimated Size ( sq. ft.)		Estimated Cost
Bioretention systems	0.351	59	25,	750	0.97	3,3	70	\$16,850
Pervious pavement	0.278	47	20,420		0.77	1,9	25	\$48,125
Rainwater harvesting	0.004	1	11	15	0.00	115 (	(gal)	\$230

#### **BEDWELL ELEMENTARY SCHOOL**



# BERNARDSVILLE FIRE COMPANY

118 Mine Brook Road Bernardsville, NJ 07924



Cisterns can be installed at the northeast and west corners of the main building to capture and reuse stormwater. A downspout planter box can be installed next to the main entrance to capture and filter stormwater. A rain garden can be installed at the bottom of the hill to help manage stormwater causing erosion along the hill. Additional measures should be taken to stabilize the slope. A preliminary soil assessment suggests that more soil testing would be required before determining the soil's suitability for green infrastructure.

Impervious C	Impervious Cover		oads from Im over (lbs/yr)	•	Runoff Volume from Impervious Cover (Mgal)			
%	sq. ft.	TP TN TSS		For the 1.25" Water Quality Storm		For an Annua Rainfall of 44		
60	27,463	1.3 13.9 126.1 0.021			0.			
Recommended Infrastructure Practices	Recharge Potential (Mgal/yr)	TSS Removal Potential (lbs/yr)	Reduction Potential		Peak Discharge Reduction Potential (cu. ft./second)	Estimated Size ( sq. ft.)		Estimated Cost
Bioretention system	0.073	12	5,3	360	0.20 7		00	\$3,500
Planter box	n/a	0.1	n/a		n/a	1 (b	ox)	\$1,000
Rainwater harvesting	0.076	13	2,2	280	0.26	2,280	(gal)	\$4,560

#### **BERNARDSVILLE FIRE COMPANY**



# BERNARDSVILLE LIBRARY

1 Anderson Hill Road Bernardsville, NJ 07924



Downspout planter boxes can be installed alongside the northern side of the building to capture and filter stormwater. Pervious pavement can be installed in the parking spaces to the east to capture, treat, and infiltrate parking lot runoff. Rain gardens can be installed adjacent to parking spaces and downspouts to capture, treat, and infiltrate runoff from the parking lot and rooftop. A preliminary soil assessment suggests that the soils have suitable drainage characteristics for green infrastructure.

Impervious C	Impervious Cover		oads from Im over (lbs/yr)	•	Runoff Volume from Impervious Cover (Mgal)			
%	sq. ft.	TP TN TSS		For the 1.25" Water Quality Storm		_	an Annual nfall of 44"	
81	106,775	5.1	5.1 53.9 490.2 0.083		0.083			2.93
Recommended Infrastructure Practices	Recharge Potential (Mgal/yr)	TSS Removal Potential (lbs/yr)	Maximum Volume Reduction Potential (gal/storm)		Peak Discharge Reduction Potential (cu. ft./second)	Estimated Size ( sq. ft.)		Estimated Cost
Bioretention systems	0.066	11	4,8	310	0.18	68	30	\$3,400
Pervious pavement	0.167	28	12,240		0.46	1,1	45	\$28,625
Planter boxes	n/a	2	n/a		n/a	2 (bo	oxes)	\$2,000

#### **BERNARDSVILLE LIBRARY**



### BERNARDSVILLE MUNICIPAL COURT & NERVINE PARK

166 Mine Brook Road Bernardsville, NJ 07924



Pervious pavement can be installed in the parking lot to capture, treat, and infiltrate parking lot runoff. Two cisterns can be attached to the building to capture and filter stormwater runoff from the rooftop. Rain gardens can be installed adjacent to the roadways to capture, treat, and infiltrate runoff from the road. A preliminary soil assessment suggests that more soil testing would be required before determining the soil's suitability for green infrastructure.

Impervious C	Cover	0	oads from Im over (lbs/yr)	•	Runoff Volume from Impervious Cover (Mgal)			
%	sq. ft.	TP TN TSS		For the 1.25" Water Quality Storm		_	an Annual nfall of 44"	
34	156,500	7.5	7.5 79.0 718.5		0.122			4.29
Recommended Infrastructure Practices	Recharge Potential (Mgal/yr)	TSS Removal Potential (lbs/yr)	Maximum Volume Reduction Potential (gal/storm)		Peak Discharge Reduction Potential (cu. ft./second)	Estimated Size ( sq. ft.)		Estimated Cost
Bioretention systems	0.241	40	17,	710	0.67 2,3		815	\$11,575
Pervious pavement	0.473	79	34,690		1.30	3,2	240	\$81,000
Rainwater harvesting	0.061	10	1,8	330	0.07	1,830	) (gal)	\$3,660



# BERNARDSVILLE MUNICIPAL COURT & NERVINE PARK



Rain gardens can be installed adjacent to the roadways to capture, treat, and infiltrate runoff from the road. A preliminary soil assessment suggests that more soil testing would be required before determining the soil's suitability for green infrastructure.

Impervious C	Impervious Cover		oads from Im over (lbs/yr)	Runoff Volume from Impervious Cover (Mgal)				
%	sq. ft.	TP	TN	TSS	SS For the 1.25" Water Quality Storm		ality For an Annu Rainfall of 44	
34	156,500	7.5	7.5 79.0 718.5		0.122		4.29	
Recommended Infrastructure Practices	Recharge Potential (Mgal/yr)	TSS Removal Potential (lbs/yr)	Maximum Volume Reduction Potential (gal/storm)		Peak Discharge Reduction Potential (cu. ft./second)	Estim Size(s		Estimated Cost
Bioretention systems	0.241	40	17,710		0.67	2,3	15	\$11,575



#### **BERNARDSVILLE MUNICIPAL POOL**

141 Seney Drive Bernardsville, NJ 07924



Two sections of parking spaces can be converted to pervious pavement to capture and infiltrate parking lot runoff. Sections of turfgrass adjacent to the parking lot can be converted to rain gardens to capture, treat, and infiltrate parking lot runoff. A preliminary soil assessment suggests that more soil testing would be required before determining the soil's suitability for green infrastructure.

Impervious C	Cover		oads from Im over (lbs/yr)	•	Runoff Volume from Impervious Cover (Mgal)			
%	sq. ft.	TP	TN	TSS	For the 1.25" Water Q Storm	uality		an Annual nfall of 44"
16	263,800	12.7	133.2	2 1,211.2 0.206		7.24		
Recommended Infrastructure Practices	Recharge Potential (Mgal/yr)	TSS Removal Potential (lbs/yr)			Peak Discharge Reduction Potential (cu. ft./second)	Estim Size (		Estimated Cost
Bioretention systems	0.088	15	6,460		0.24 8		15	\$4,225
Pervious pavement	0.460	77	33,760		1.27	3,1	50	\$78,750

# BERNARDSVILLE MUNICIPAL POOL



### **BERNARDSVILLE SCHOOL OF MUSIC**

75 Claremont Road #101 Bernardsville, NJ <u>07924</u>



Pervious pavement can be installed in the back parking lot to capture, treat, and infiltrate parking lot runoff. Downspout planter boxes can be installed at the bases of the downspouts connected to the support beams at the southeast corner of the building to capture and filter stormwater. A preliminary soil assessment suggests that more soil testing would be required before determining the soil's suitability for green infrastructure.

Impervious C	Cover	Existing Loads from Impervious Cover (lbs/yr)			Runoff Volume from Impervious Cover (Mgal)			
%	sq. ft.	TP	TN	TSS	For the 1.25" Water Q Storm	uality	ality For an A Rainfall	
81	29,441	1.4	14.9	135.2	0.023	0.023		0.81
Recommended Infrastructure Practices	Recharge Potential (Mgal/yr)	TSS Removal Potential (lbs/yr)	Reduction Potential		Peak Discharge Reduction Potential (cu. ft./second)	Estim Size(		Estimated Cost
Pervious pavement	0.423	71	31,050		1.17 2,9		00	\$72,500
Planter boxes	n/a	2	2 n/a		n/a	3 (bo	xes)	\$3,000

# BERNARDSVILLE SCHOOL OF MUSIC

# **CURRENT CONDITION**



#### **BERNARDSVILLE SCHOOL OF MUSIC**

75 Claremont Road #101 Bernardsville, NJ 07924

# **CONCEPT DESIGN**



#### **BERNARDSVILLE SCHOOL OF MUSIC**

75 Claremont Road #101 Bernardsville, NJ 07924



# CHURCH OF SAINT JOHN OF THE MOUNTAIN

370 Mount Harmony Road Bernardsville, NJ 07924



Rain gardens can be installed at the corner of the sidewalk and adjacent to the shed to the north of the church to capture, treat, and infiltrate rooftop runoff. Downspout planter boxes can be installed at the northeast corner of the building to capture and filter stormwater. A preliminary soil assessment suggests that more soil testing would be required before determining the soil's suitability for green infrastructure.

Impervious C	Impervious Cover		oads from Im over (lbs/yr)	Runoff Volume from Impervious Cover (Mgal)				
%	sq. ft.	TP	TN	TSS	For the 1.25" Water Q Storm	uality	lity For an Annual Rainfall of 44"	
27	33,683	1.6	1.6 17.0 154.7 0.026		0.92		0.92	
Recommended Infrastructure Practices	Recharge Potential (Mgal/yr)	TSS Removal Potential (lbs/yr) Maximum Volume Reduction Potential (gal/storm)		n Potential	Peak Discharge Reduction Potential (cu. ft./second)	Estim Size ( :		Estimated Cost
Bioretention systems	ention systems 0.042 7		3,1	00	0.14	40	)5	\$2,025
Planter boxes n/a		1	n,	/a	n/a	2 (bo	xes)	\$2,000

### CHURCH OF SAINT JOHN OF THE MOUNTAIN



### FAR HILLS COUNTRY DAY SCHOOL

#### 697 US-202 Far Hills, NJ 07931



Rain gardens can be installed in the turfgrass to capture, treat, and infiltrate rooftop and parking lot runoff. Downspout planter boxes can be installed in the courtyard to capture and filter stormwater. A preliminary soil assessment suggests that more soil testing would be required before determining the soil's suitability for green infrastructure.

Impervious C	Cover	0	oads from Im over (lbs/yr)		Runoff Volume from Impervious Cover (Mgal)			
%	sq. ft.	TP	TN	TSS	For the 1.25" Water Q Storm	5		an Annual nfall of 44"
44	350,940	16.9	177.2	7.2 1,611.3 0.273		9.63		
Recommended Infrastructure Practices	Recharge Potential (Mgal/yr)	TSS Removal Potential (lbs/yr)	Maximum Volume Reduction Potential (gal/storm)		Peak Discharge Reduction Potential (cu. ft./second)	Estim Size (		Estimated Cost
Bioretention systems	0.229	38	16,820		0.63 2,2		200	\$11,000
Planter boxes	n/a	2	n/a		n/a	3 (bc	oxes)	\$3,000

# FAR HILLS COUNTRY DAY SCHOOL

# **CURRENT CONDITION**



#### FAR HILLS COUNTRY DAY SCHOOL

697 US-202 Far Hills, NJ 07931

# **CONCEPT DESIGN**



### FAR HILLS COUNTRY DAY SCHOOL

697 US-202 Far Hills, NJ 07931



# FIRST CHURCH OF CHRIST, SCIENTIST

11 Meeker Road Bernardsville, NJ 07924



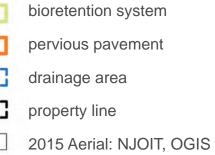
A rain garden can be installed in the turfgrass court to capture, treat, and infiltrate parking lot runoff. Pervious pavement can be installed in the parking spaces to capture, treat, and infiltrate parking lot runoff. A preliminary soil assessment suggests that more soil testing would be required before determining the soil's suitability for green infrastructure.

Impervious C	Cover	Existing Loads from Impervious Cover (lbs/yr)			Runoff Volume from Impervious Cover (Mgal)			
%	sq. ft.	TP	TN	TSS	For the 1.25" Water Q Storm	~		an Annual nfall of 44"
29	29,507	1.4	14.9 135.5 0.023		0.81			
Recommended Infrastructure Practices	Recharge Potential (Mgal/yr)	TSS Removal Potential (lbs/yr)	Maximum Volume Reduction Potential (gal/storm)		Peak Discharge Reduction Potential (cu. ft./second)	Estim Size (		Estimated Cost
Bioretention system	0.133	22	9,790		0.37	1,2	80	\$6,400
Pervious pavement	0.141	24	10,380		0.39	97	70	\$24,250

# FIRST CHURCH OF CHRIST, SCIENTIST









#### 321 Mine Brook Road Bernardsville, NJ 07924

### **GOOD SHEPHERD CHURCH**



Rain gardens can be installed in the courtyard in the corner of the building and adjacent to the parking lot south of the building to capture, treat, and infiltrate rooftop and parking lot runoff. Pervious pavement can be installed in the small area of parking spaces in front and in the larger parking lot in the rear of the building to capture, treat, and infiltrate parking lot runoff. A preliminary soil assessment suggests that more soil testing would be required before determining the soil's suitability for green infrastructure.

Impervious (	Cover	Ŭ	oads from Im over (lbs/yr)		Runoff Volume from Impervio	ous Cover (Mgal)
%	sq. ft.	TP TN		TSS	For the 1.25" Water Quality Storm	For an Annual Rainfall of 44"
19	19 71,293		36.0	327.3	0.056	1.96

Recommended Infrastructure Practices	Recharge Potential (Mgal/yr)	TSS Removal Potential (lbs/yr)	Maximum Volume Reduction Potential (gal/storm)	Peak Discharge Reduction Potential (cu. ft./second)	Estimated Size ( sq. ft.)	Estimated Cost
Bioretention systems	0.231	39	16,920	0.64	2,215	\$11,075
Pervious pavement	0.270	45	19,810	0.74	1,850	\$46,250

#### **GOOD SHEPHERD CHURCH**



#### SACRED HEART CHAPEL

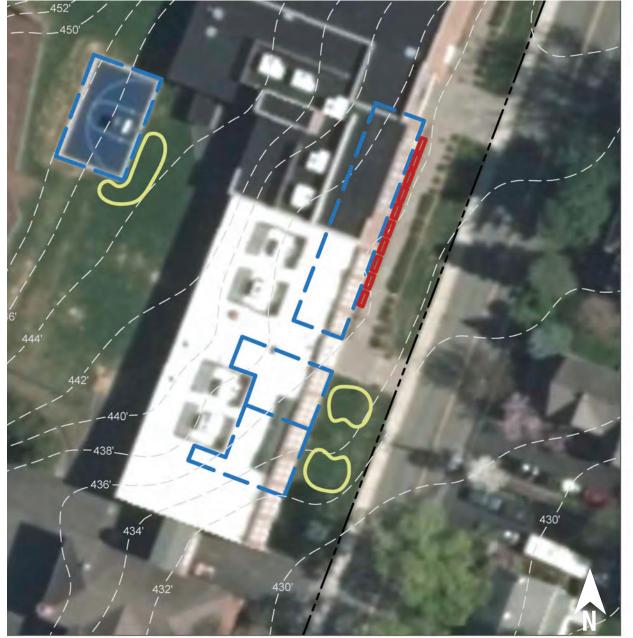
47 Bernards Avenue Bernardsville, NJ 07924



Rain gardens can be installed in front of the building to capture, treat, and infiltrate roof runoff. Parking spots can be replaced with porous asphalt to capture and infiltrate stormwater. Installing a cistern will capture roof runoff and provide water for washing vehicles or other non-potable uses. A preliminary soil assessment suggests that the soils have suitable drainage characteristics for green infrastructure.

Impervious Cover		Existing Loads from Impervious Cover (lbs/yr)			Runoff Volume from	Impervious Cover (Mgal)			
%	sq. ft.	TP	TN	TSS				r an Annual infall of 44"	
50	7,656	0.4	3.9	35.2	0.006			0.21	
Recommended Infrastructure Practices	Recharge Potential (Mgal/yr)	TSS Removal Potential (lbs/yr)	Reduction	n Volume n Potential storm)	Peak Discharge Reduction Potential (cu. ft./second)	Estimated Size ( sq. ft.)		Estimated Cost	
Bioretention system	0.024	4	1,770		0.07	230		\$1,150	
Pervious pavement	0.022	4	1,650		0.06	160		\$4,000	
Planter box	n/a	1	n/a		n/a	1 (box)		\$1,000	

#### SACRED HEART CHAPEL





	bioretention system
	planter box
[]	drainage area
[]	property line
	2015 Aerial: NJOIT, OGIS



### SCHOOL OF SAINT ELIZABETH

30 Seney Drive Bernardsville, NJ 07924



Rain gardens can be installed on either side of the red tree shown to the southeast of the school and along the southeast corner of the tennis court to capture, treat, and infiltrate rooftop and pavement runoff. Downspout planter boxes can be installed to the right of the main entrance to capture and filter stormwater. A preliminary soil assessment suggests that more soil testing would be required before determining the soil's suitability for green infrastructure.

Impervious Cover		Existing Loads from Impervious Cover (lbs/yr)			Runoff Volume from	Impervious Cover (Mgal)		
%	sq. ft.	TP	TN	TSS	For the 1.25" Water Quality Storm		For an Annual Rainfall of 44"	
42	110,897	5.3	56.0	509.2	0.086	3.04		
Recommended Infrastructure Practices	Recharge Potential (Mgal/yr)	TSS Removal Potential (lbs/yr)	Reduction	n Volume n Potential storm)	Peak Discharge Reduction Potential (cu. ft./second)	Estimated Size ( sq. ft.)		Estimated Cost
Bioretention systems	0.083	14	6,120		0.23	815		\$4,075
Planter boxes	n/a	8	n/a		n/a	10 (boxes)		\$10,000

# SCHOOL OF SAINT ELIZABETH

# **CURRENT CONDITION**



# SCHOOL OF SAINT ELIZABETH


30 Seney Drive Bernardsville, NJ 07924

# **CONCEPT DESIGN**



### SCHOOL OF SAINT ELIZABETH

30 Seney Drive Bernardsville, NJ 07924





	bioretention system
[]	drainage area
[]	property line
	2015 Aerial: NJOIT, OGIS



# SAINT BERNARD'S CHURCH



A rain garden can be installed along the southeast side of the church and at the bottom of a hill on the property to capture, treat, and infiltrate parking lot and rooftop runoff. A preliminary soil assessment suggests that more soil testing would be required before determining the soil's suitability for green infrastructure.

Impervious Cover		Existing Loads from Impervious Cover (lbs/yr)			Runoff Volume from Impervious Cover (Mgal)			
%	sq. ft.	TP	TN	TSS	For the 1.25" Water Quality Storm		For an Annual Rainfall of 44"	
50	78,635	3.8	39.7	361.0	0.061		2.16	
Recommended Infrastructure Practices	Recharge Potential (Mgal/yr)	TSS Removal Potential (lbs/yr)	Maximum Volume Reduction Potential (gal/storm)		Peak Discharge Reduction Potential (cu. ft./second)	Estimated Size ( sq. ft.)		Estimated Cost
Bioretention systems	0.056	9	4,130		0.16	540		\$2,700





	bioretention system
	downspout planter box
63	drainage area
[]	property line
	2015 Aerial: NJOIT, OGIS



### BERNARDS HIGH SCHOOL & SOMERSET HILLS SCHOOL DISTRICT

25 Olcott Avenue Bernardsville, NJ 07924



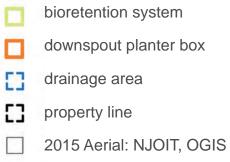
Rain gardens can be installed in the front of the School District building to capture, treat, and infiltrate runoff from connected downspouts. A section of parking spaces in the high school parking lot can be converted to porous asphalt, which will then overflow to a rain garden to capture, treat, and infiltrate runoff from the parking lot. A turfgrass area can be converted to a rain garden to capture runoff from the roadway in front of the high school. A preliminary soil assessment suggests that more soil testing would be required before determining the soil's suitability for green infrastructure.

Impervious Cover		Existing Loads from Impervious Cover (lbs/yr)			Runoff Volume from Impervious Cover (Mgal)				
%	sq. ft.	TP	TN	TSS	For the 1.25" Water Quality Storm			For an Annual Rainfall of 44"	
50	554,590	26.7	280.1	2,546.3	0.432	15.21			
Recommended Infrastructure Practices	Recharge Potential (Mgal/yr)	TSS Removal Potential (lbs/yr)	Reduction	n Volume n Potential storm)	Peak Discharge Reduction Potential (cu. ft./second)	Estimated Size ( sq. ft.)		Estimated Cost	
Bioretention systems	0.422	71	30,980		1.16	3,560		\$17,800	
Pervious pavement	0.473	79	34,740 1.31 3,245		45	\$81,125			

### BERNARDS HIGH SCHOOL & SOMERSET HILLS SCHOOL DISTRICT







0' 50' 100'

### BERNARDS HIGH SCHOOL & SOMERSET HILLS SCHOOL DISTRICT

#### 25 Olcott Avenue Bernardsville, NJ 07924



Rain gardens can be installed in the front of the School District building to capture, treat, and infiltrate runoff from connected downspouts. A section of parking spaces in the high school parking lot can be converted to porous asphalt, which will then overflow to a rain garden to capture, treat, and infiltrate runoff from the parking lot. A turfgrass area can be converted to a rain garden to capture runoff from the roadway in front of the high school. A preliminary soil assessment suggests that more soil testing would be required before determining the soil's suitability for green infrastructure.

Impervious Cover		Existing Loads from Impervious Cover (lbs/yr)			Runoff Volume from Impervious Cover (Mgal)			
%	sq. ft.	TP	TN	TSS	For the 1.25" Water Q Storm	-	For an Annual Rainfall of 44"	
50	554,590	26.7	280.1	2,546.3	0.432	15.21		
Recommended Infrastructure Practices	Recharge Potential (Mgal/yr)	TSS Removal Potential (lbs/yr)	Reduction	n Volume n Potential storm)	Peak Discharge Reduction Potential (cu. ft./second)	Estimated Size ( sq. ft.)		Estimated Cost
Bioretention systems	0.422	71	30,980		1.16	3,560		\$17,800
Pervious pavement	0.473	79	34,	740	1.31	3,245		\$81,125

## BERNARDS HIGH SCHOOL & SOMERSET HILLS SCHOOL DISTRICT







# **APPENDIX A: COMMUNITY ENGAGEMENT & EDUCATION**

## **BUILD A RAIN BARREL WORKSHOP**



With the *Build a Rain Barrel* workshop, community members participate in a short presentation on stormwater management and water conservation and then learn how to build their own rain barrel. Workshop participants work with trained experts to convert 55 gallon plastic food-grade drums into rain barrels. They are able to take an active role in recycling rainwater by installing a rain barrel at their house! Harvesting rainwater has many benefits including saving water, saving money, and preventing basement flooding. By collecting rainwater, homeowners are helping to reduce flooding and pollution in local waterways. When rainwater flows across hard surfaces like rooftops, driveways, roadways, parking lots, and compacted lawns, it carries pollution to our local waterways. Harvesting the rainwater in a rain barrel is just one of the ways homeowners can reduce the amount of rainwater draining from their property and help reduce neighborhood flooding problems.

## **STORMWATER MANAGEMENT IN YOUR SCHOOLYARD**





The Stormwater Management in Your Schoolyard program provides educational lectures, hands-on activities, and community-level outreach for students on the topics of water quality issues and stormwater management practices such as rain gardens and rain barrels. Program objectives include the exploration of various aspects of the natural environment on school grounds, the detailed documentation of findings related to these explorations, and the communication of these findings to the school community. As part of this program, several New Jersey State Core Curriculum Content Standards for science (5.1, 5.3, and 5.4), 21st-century life and careers (9.1, 9.3, and 9.4), and social studies (6.3) are addressed. Every school is unique in its need for stormwater management, so each school's Stormwater Management in Your Schoolyard program can be delivered in a variety of ways. This program can be tailored for grades K-8 or 9-12 and can be offered to meet a variety of schedules.



# APPENDIX B: MAINTENANCE PROCEDURES

## MAINTAINING BERNARDSVILLE BOROUGH'S GREEN INFRASTRUCTURE SYSTEMS

Bankly

Rain Garden Stormwater Planter Tree Filter Box

Rain Barrel Cistern



Porous Asphalt Underground Detention

**84** 

### RAIN GARDEN / STORMWATER PLANTER / TREE FILTER BOX

#### Weekly

- Water
- Weed
- Inspect for invasive plants, plant health, excessive sediment, and movement of sediment within the rain garden
- Observe the rain garden during rain events and note any successes (Example of success: stormwater runoff picks up oil and grease from the parking lot, flows through a curb cut, and into a rain garden; the rain garden traps the nonpoint source pollutants before they reach the nearby waterway)

### Annually

- Mulch in the spring to retain a 3-inch mulch layer in the garden
- Prune during dormant season to improve plant health
- Remove sediment
- Plant
- Test the soil (every 3 years)
- Harvest plants to use in other parts of the landscape
- Clean debris from gutters connected to rain garden
- Replace materials (such as river rock and landscape fabric) where needed









#### **RAIN BARREL**

- Keep screen on top and a garden hose attached to the overflow to prevent mosquitoes; change screen every two years
- Remove debris from screen after storms
- Disconnect the barrel in winter; store inside or outside with a cover
- Clean out with long brush and water/dilute bleach solution (~3%)



### CISTERN

- In the fall prepare your cistern for the winter by diverting flow so no water can enter and freeze within the barrel
- Weekly check: Check for leaks, clogs and other obstructions, holes and vent openings where animals, insects, and rodents may enter; repair leaks with sealant; drain the first flush diverter/ roof washer after every rainfall event
- Monthly check: Check roof and roof catchments to make sure no debris is entering the gutter and downspout directed into the cistern; keep the roof, gutters, and leader inlets clear of leaves; inspect the first flush filter and all of its attachments and make any necessary replacements; inspect cistern cover, screen, overflow pipe, sediment trap and other accessories and make any necessary replacements

### POROUS ASPHALT

- Materials cost is ~20-25% more than traditional asphalt
- Long-term maintenance is required by routine quarterly vacuum sweeping
- Sweeping cost may be off-set by reduced deicing costs
- Asphalt repairs can be made with standard asphalt not to exceed 10% of surface area
- Concrete repairs can be made with standard concrete not to exceed 10% of the surface area



### UNDERGROUND DETENTION

- Periodic inspections of the inlet and outlet areas to ensure correct operation of system
- Clean materials trapped on grates protecting catch basins and inlet area monthly
- Primary maintenance concerns are removal of floatables that become trapped and removal of accumulating sediments within the system; this should be done at least on an annual basis
- Proprietary traps and filters associated with stormwater storage units should be maintained as recommended by the manufacturer
- Any structural repairs required to inlet and outlet areas should be addressed in a timely manner on an as needed basis
- Local authorities may require annual inspection or require that they carry out inspections and maintenance



