

## **ACKNOWLEDGEMENTS**

This document has been prepared by the Rutgers Cooperative Extension Water Resources Program, with funding and direction from Westfield and the New Jersey Agricultural Experiment Station, to highlight green infrastructure opportunities within Westfield.

We would like to thank the New Jersey Agricultural Experiment Station and Westfield for their input and support in creating this document.



# **TABLE OF CONTENTS**

- 4 Glossary Of Terms
- 7 Introduction
- Green Infrastructure Practices
- Green Infrastructure in Westfield
  - 97 Appendix A: Community Engagement & Education
  - **Appendix B**: Maintenance Procedures

# GLOSSARY OF GREEN INFRASTRUCTURE TERMINOLOGY

BEST MANAGEMENT PRACTICE (BMP)

Activities or structural improvements that help reduce the quantity and improve the quality of stormwater runoff

2 COMBINED SEWER OVERFLOW (CSO)

During wet weather events, stormwater flows can exceed the capacity of the combined sewer system and/or the sewage treatment plant causing an overflow of a slurry of untreated wastewater and stormwater to local waterways.

3 COMBINED SEWER SYSTEM (CSS)

A wastewater collection system designed to carry sanitary sewage (consisting of domestic, commercial, and industrial wastewater) and stormwater (surface drainage from rainfall or snowmelt) in a single pipe to a treatment facility

4 CONNECTED IMPERVIOUS SURFACE

When stormwater runoff flows directly from an impervious surface to a local waterway or a sewer system, the impervious surface is considered "connected" or "directly connected."

5 DISCONNECTED IMPERVIOUS SURFACE

When stormwater runoff flows from an impervious surface onto a pervious surface or into a green infrastructure practice prior to entering a local waterway or a sewer system, the impervious surface is considered "disconnected."

6	GREEN INFRASTRUCTURE PRACTICE	A stormwater management practice that captures, filters, absorbs, and/or reuses stormwater to help restore the natural water cycle by reducing stormwater runoff, promoting infiltration, and/or enhancing evapotranspiration
7	IMPERVIOUS COVER ASSESSMENT (ICA)	Readily available land use/land cover data from the New Jersey geographic information system (GIS) database are used to determine the percentage of impervious cover in municipalities by subwatershed. The ICA includes calculations of stormwater runoff volumes associated with impervious surfaces.
8	IMPERVIOUS COVER REDUCTION ACTION PLAN (RAP)	A plan that identifies opportunities to retrofit specific sites with green infrastructure practices to reduce the impacts of stormwater runoff from impervious surfaces
9	IMPERVIOUS SURFACE	Any surface that has been covered with a layer of material so that it is highly resistant to infiltration by water (e.g., paved roadways, paved parking areas, and building roofs)
10	LONG-TERM CONTROL PLAN (LTCP)	A systemwide evaluation of the sewage infrastructure and the hydraulic relationship between sewers, precipitation, treatment capacity, and overflows; it identifies measures needed to eliminate or reduce the occurrence of CSOs
11	LOW IMPACT DEVELOPMENT (LID)	A land planning and engineering design approach that emphasizes

conservation and use of on-site natural features to manage

stormwater runoff and protect water quality

MUNICIPAL SEPARATE STORM SEWER SYSTEM (MS4)

A conveyance or system of conveyances (including roads with drainage systems, municipal streets, catch basins, curbs, gutters, ditches, man-made channels, or storm drains) that transports stormwater runoff to local waterways or stormwater facilities such as a detention basin

13 NONPOINT SOURCE (NPS) POLLUTION

"Nonpoint source pollution" is also called "people pollution." It is the pollution that comes from our everyday lives. It is the fertilizers that wash off farms and lawns. It is the pet waste that washes into streams. It is the sediment (or soil) that erodes from the land into local waterways. It is the oil and grease that comes from parking lots. Finally, it is the pollutants such as nitrogen, phosphorus, and heavy metals that settle out of the atmosphere onto roads and rooftops. When it rains, stormwater runoff carries nonpoint source pollution and may ultimately wash it into waterways.

14 PERVIOUS SURFACE

Any surface that allows water to pass through it (e.g., lawn area)

15 STORMWATER RUNOFF

The water from rain or melting snows that can become "runoff" flowing over the ground surface and returning to lakes and streams

### INTRODUCTION

By using cost-effective green infrastructure practices, Westfield can begin to reduce the negative impacts of stormwater runoff and decrease the pressure on local infrastructure and waterways. This feasibility study is intended to be used as a guide for the community of Westfield to begin implementing green infrastructure practices while demonstrating to residents and local leaders the benefits of and opportunities for better managing stormwater runoff.

For Westfield, potential green infrastructure projects have been identified. Each project has been classified as a mitigation opportunity for recharge potential, total suspended solids removal, and stormwater peak reduction. For each proposed green infrastructure practice, detailed green infrastructure information sheets provide an estimate of gallons of stormwater captured and treated per year. Additionally, concept designs for three of the potential green infrastructure projects have been developed. These concept designs provide an aerial photograph of the site and details of the proposed green infrastructure practices. Lastly, Appendix A of this document offers information about community engagement opportunities related to green infrastructure, while Appendix B provides maintenance guidelines for green infrastructure practices.





Rutgers University professor, Tobiah Horton, reviews a rain garden design with a homeowner.



A community garden that harvests and recycles rainwater

# WHAT IS GREEN INFRASTRUCTURE?

Green infrastructure is an approach to stormwater management that is cost-effective, sustainable, and environmentally friendly. Green infrastructure projects capture, filter, absorb, and reuse stormwater to maintain or mimic natural systems and to treat runoff as a resource. As a general principle, green infrastructure practices use soil and vegetation to recycle stormwater runoff through infiltration and evapotranspiration. When used as components of a stormwater management system, green infrastructure practices such as bioretention, green roofs, porous pavement, rain gardens, and vegetated swales can produce a variety of environmental benefits. In addition to effectively retaining and infiltrating rainfall, these technologies can simultaneously help filter air pollutants, reduce energy demands, mitigate urban heat islands, and sequester carbon while also providing communities with aesthetic and natural resource benefits (USEPA, 2013).



Rain barrel workshop participants



A rain garden after planting

## **WHAT IS** STORMWATER?

When rainfall hits the ground, it can soak into the ground or flow across the surface. When rainfall flows across a surface, it is called "stormwater" runoff. Pervious surfaces allow stormwater to readily soak into the soil and recharge groundwater. An impervious surface can be any material that has been placed over soil that prevents water from soaking into the ground. Impervious surfaces include paved roadways, parking lots, sidewalks, and rooftops. As impervious areas increase, so does the amount of stormwater runoff. New Jersey has many problems due to stormwater runoff from impervious surfaces, including:

- POLLUTION: According to the 2010 New Jersey Water Quality Assessment Report, 90% of the assessed waters in New Jersey are impaired. Urban-related stormwater runoff is listed as the most probable source of impairment (USEPA, 2013). As stormwater flows over the ground, it picks up pollutants, including animal waste, excess fertilizers, pesticides, and other toxic substances. These pollutants are carried to waterways.
- FLOODING: Over the past decade, the state has seen an increase in flooding. Communities around the state have been affected by these floods. The amount of damage caused has increased greatly with this trend, costing billions of dollars over this time span.
- EROSION: Increased stormwater runoff causes an increase in stream velocity. The increased velocity after storm events erodes stream banks and shorelines, degrading water quality. This erosion can damage local roads and bridges and cause harm to wildlife.



Stormwater catch basin







To protect and repair our waterways, reduce flooding, and stop erosion, stormwater runoff has to be better managed. Impervious surfaces need to be disconnected with green infrastructure to prevent stormwater runoff from flowing directly into New Jersey's waterways. Disconnection redirects runoff from paving and rooftops to pervious areas in the landscape.

# WHY ARE IMPERVIOUS SURFACES IMPORTANT?

The primary cause of the pollution, flooding, and erosion problems is the quantity of impervious surfaces draining directly to local waterways. New Jersey is one of the most developed states in the country. Currently, the state has the highest percent of impervious cover in the country at 12.1% of its total area (Nowak & Greenfield, 2012). Many of these impervious surfaces are directly connected to local waterways (i.e., every drop of rain that lands on these impervious surfaces ends up in a local river, lake, or bay without any chance of being treated or soaking into the ground).

The literature suggests a link between impervious cover and stream ecosystem impairment (Schueler, 1994; Arnold and Gibbons, 1996; May et al., 1997). Impervious cover may be linked to the quality of lakes, reservoirs, estuaries, and aquifers (Caraco et al., 1998), and the amount of impervious cover in a watershed can be used to project the current and future quality of streams. Based on the scientific literature, Caraco et al. (1998) classified urbanizing streams into the following three categories: sensitive streams, impacted streams, and non-supporting streams. Schueler (1994, 2004) developed an impervious cover model that classified "sensitive streams" as typically having a watershed impervious surface cover from 0-10%. "Impacted streams" have a watershed impervious cover ranging from 11-25% and typically show clear signs of degradation from urbanization. "Non-supporting streams" have a watershed impervious cover of greater than 25%; at this high level of impervious cover, streams are simply conduits for stormwater flow and no longer support a diverse stream community. Schueler et al. (2009) reformulated the impervious cover model based upon new research that had been conducted. This new analysis determined that stream degradation was first detected at 2 to 15% impervious cover. The updated impervious cover model recognizes the wide variability of stream degradation at impervious cover below 10%. The updated model also moves away from having a fixed line between stream quality classifications. For example, 5 to 10% impervious cover is included for the transition from sensitive to impacted, 20 to 25% impervious cover for the transition from impacted to non-supporting, and 60 to 70% impervious cover for the transition from non-supporting to urban drainage.





Mountains

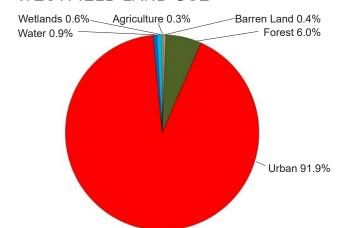
# **WESTFIELD**

Westfield is located in Union County. The municipality covers an area totaling about 34.7 square miles and has a population of 30,316 according to the 2010 US Census. Westfield shares its northern border with Mountainside and eastern boarder with Garwood. To the southeast is the community of Clark, and to the southwest is the community of Scotch Plains. In the event of a heavy storm, much of the municipality's runoff travels into nearby waterbodies untreated. By evaluating the feasibility of green infrastructure, Westfield can identify cost-effective ways to help mitigate water quality and local flooding issues.

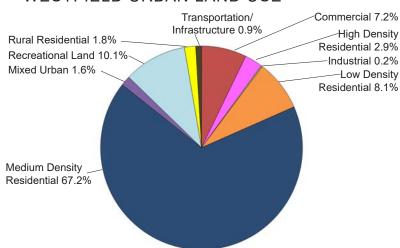
# **LAND USE IN WESTFIELD**

Westfield is dominated by urban land uses. A total of 91.9% of the municipality's land use is classified as urban. Of the urban land in Westfield, medium density residential is the dominant land use. Urban land uses tend to have a high percentage of impervious surfaces.

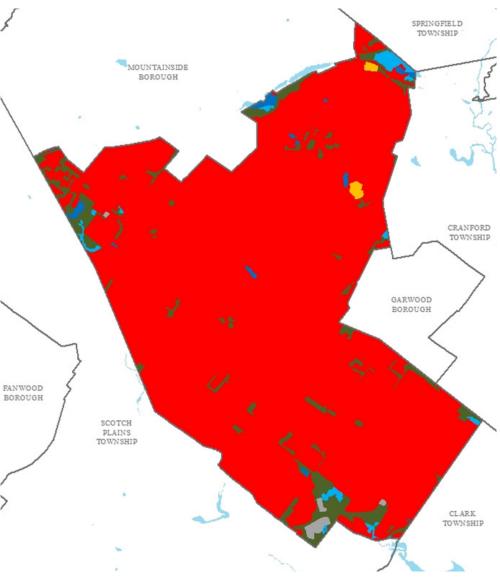
#### WESTFIELD LAND USE



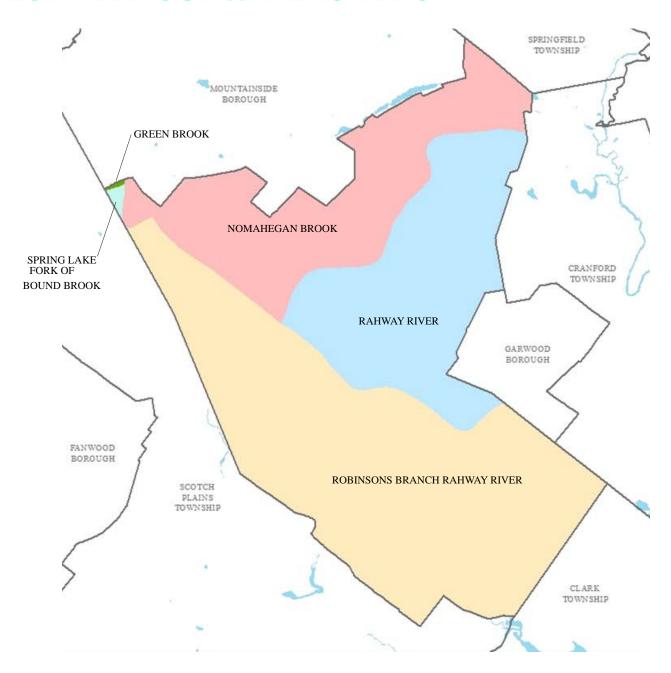
#### WESTFIELD URBAN LAND USE



#### WESTFIELD LAND USE



# **WESTFIELD SUBWATERSHEDS**



## **IMPERVIOUS COVER ANALYSIS**

The first step to reducing the impacts from impervious surfaces is to conduct an impervious cover assessment. This assessment can be completed on different scales: individual lot, municipality, or watershed. Impervious surfaces need to be identified for stormwater management.

The New Jersey Department of Environmental Protection's (NJDEP) 2015 land use/land cover geographical information system (GIS) data layer categorizes Westfield into many unique land use areas, assigning a percent impervious cover for each delineated area. These impervious cover values are used to estimate the impervious coverage for Westfield. Based upon the 2015 NJDEP land use/land cover data, approximately 37.6% of Westfield has impervious cover.

Water resources are typically managed on a watershed/ subwatershed basis; therefore an impervious cover analysis has been performed for each subwatershed within Westfield Township (Table 1). On a subwatershed basis, impervious cover ranges from 14.3% in the Spring Lake Fork of Bound Brook subwatershed to 38.3% in the Rahway River subwatershed. Evaluating impervious cover on a subwatershed basis allows the municipality to focus impervious cover reduction or disconnection efforts in the subwatersheds where frequent flooding occurs.





TABLE 1. IMPERVIOUS COVER ANALYSIS BY SUBWATERSHED FOR WESTFIELD

Subwatershed	Total Area	Land Use Area	Water Area	Impervious Cover	
	(ac)	(ac)	(ac)	(ac)	(%)
Green Brook	15.6	2.6	13.1	0.7	28.7%
Nomahegan Brook	1,036.2	1,005.2	31.0	218.0	21.7%
Rahway River	1,082.6	1,078.1	4.5	412.8	38.3%
Robisons Branch Rahway River	2,200.8	2,193.1	7.7	727.9	33.2%
Spring Lake Fork of Bound Brook	10.0	10.0	0.0	1.4	14.3%
Total	4,345.3	4,289.1	56.2	1,611.7	37.6%

TABLE 2. STORMWATER RUNOFF VOLUMES FROM IMPERVIOUS SURFACES BY SUBWATERSHED IN WESTFIELD

Subwatershed	Total Runoff Volume for the 1.25" NJ Water Quality Storm (Mgal)	Total Runoff Volume for the NJ Annual Rainfall of 44" (Mgal)	Total Runoff Volume for the 2-year Design Storm (3.39") (Mgal)	Total Runoff Volume for the 10-year Design Storm (5.17") (Mgal)	Total Runoff Volume for the 100 Year Design Storm(8.69") (Mgal)
Green Brook	0.0	0.9	0.1	0.1	0.2
Nomahegan Brook	7.4	260.4	20.1	30.8	51.5
Rahway River	14.0	493.2	38.1	58.3	97.5
Robisons Branch Rahway River	24.7	869.6	67.2	102.8	171.9
Spring Lake Fork of Bound Brook	0.0	1.7	0.1	0.2	0.3
Total	54.7	1,925.5	148.8	227.6	380.7

In developed landscapes, stormwater runoff from parking lots, driveways, sidewalks, and rooftops flows to drainage pipes that feed the sewer system. The cumulative effect of these impervious surfaces and thousands of connected downspouts reduces the amount of water that can infiltrate into soils and greatly increases the volume and rate of runoff that flows to waterways.

Stormwater runoff volumes (specific to Westfield, Union County) associated with impervious surfaces have been calculated for the following storms: the New Jersey water quality design storm of 1.25 inches of rain, an annual rainfall of 44 inches, the 2-year design storm (3.39 inches of rain), the 10-year design storm (5.17 inches of rain), and the 100-year design storm (8.69 inches These runoff volumes are of rain). summarized in Table 2. A substantial amount of rainwater drains from impervious surfaces in Westfield Township. For example, if the stormwater runoff from one water quality storm (1.25 inches of rain) in the Robinsons Branch subwatershed was harvested and purified, it could supply water to 226 homes for one year (assuming 300 gallons per day per home).

# WHAT CAN WE DO ABOUT IMPERVIOUS SURFACES?

Once impervious surfaces have been identified, there are three steps to better manage these surfaces through green infrastructure practices.

Eliminate surfaces that are not necessary. One method to reduce impervious cover is to "depave." Depaving is the act of removing paved impervious surfaces and replacing them with pervious soil and vegetation that will allow for the infiltration of rainwater. Depaving leads to the recreation of natural areas that will help reduce flooding, increase wildlife habitat, and positively enhance water quality as well as beautify neighborhoods.



Reduce or convert impervious surfaces. There may be surfaces that are required to be hardened, such as roadways or parking lots, but could be made smaller and still be functional. A parking lot that has two-way cart ways could be converted to one-way cart ways. There also are permeable paving materials such as porous asphalt, pervious concrete, or permeable paving stones that could be substituted for impermeable paving materials.



Disconnect impervious surfaces from flowing directly to local waterways. There are many ways to capture, treat, and infiltrate stormwater runoff from impervious surfaces. Opportunities also exist to harvest rainwater for non-potable uses such as water gardens.



















# **GREEN INFRASTRUCTURE PRACTICES**

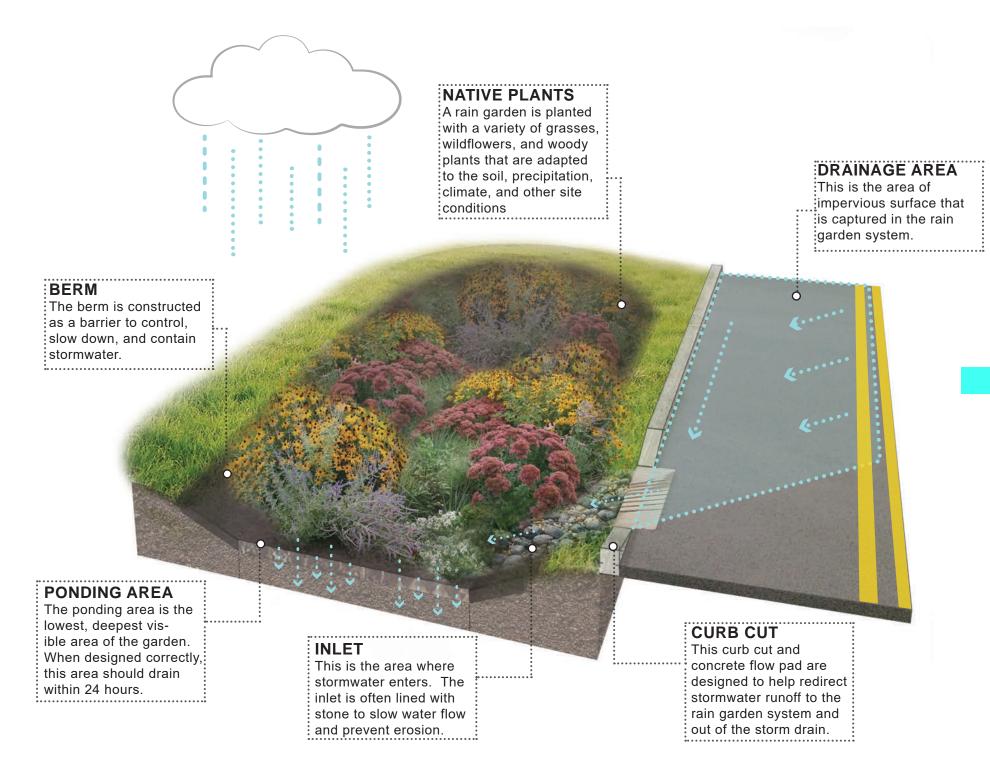
## **BIORETENTION SYSTEMS**

A rain garden, or bioretention system, is a landscaped, shallow depression that captures, filters, and infiltrates stormwater runoff. The rain garden removes nonpoint source pollutants from stormwater runoff while recharging groundwater. A rain garden serves as a functional system to capture, filter, and infiltrate stormwater runoff at the source while being aesthetically pleasing. Rain gardens are an important tool for communities and neighborhoods to create diverse, attractive landscapes while protecting the health of the natural environment. Rain gardens can also be installed in areas that do not infiltrate by incorporating an underdrain system.

Rain gardens can be implemented throughout communities to begin the process of re-establishing the natural function of the land. Rain gardens offer one of the quickest and easiest methods to reduce runoff and help protect our water resources. Beyond the aesthetic and ecological benefits, rain gardens encourage environmental stewardship and community pride.







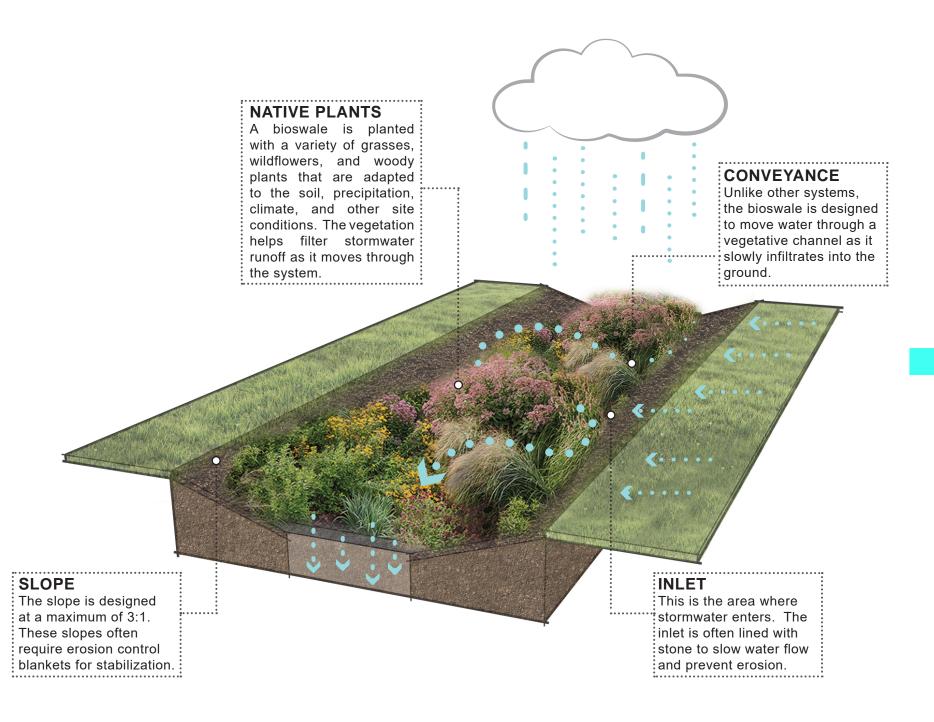
# **BIOSWALES**

Bioswales are landscape features that convey stormwater from one location to another while removing pollutants and allowing water to infiltrate. Bioswales are often designed for larger scale sites where water needs time to move and slowly infiltrate into the groundwater.

Much like the rain garden systems, bioswales can also be designed with an underdrain pipe that allows excess water to discharge to the nearest catch basin or existing stormwater system.







# **RAINWATER HARVESTING SYSTEMS**

These systems capture rainwater, mainly from rooftops, in cisterns or rain barrels. The water can then be used for watering gardens, washing vehicles, or for other non-potable uses.

Rainwater harvesting systems come in all shapes and sizes. These systems are good for harvesting rainwater in the spring, summer, and fall but must be winterized during the colder months. Cisterns are winterized, and then their water source is redirected from the cistern back to the original discharge area.





#### DRAINAGE AREA

This is the area of impervious surface that is captured in the rainwater harvesting system. In this case, it is a structure rooftop.

#### GUTTER

This captures runoff from the rooftop and diverts it to the rainwater harvesting system.

#### FIRST FLUSH DIVERTER

This mechanism is installed to by-pass the first several gallons of runoff which tend to be the dirtiest water before it enters the tank.

#### **CISTERN TANK**

This tank is designed in different sizes to accommodate the runoff from a designated drainage area.

#### **SPIGOT**

A spigot is installed near the base of the cistern tank to allow water to be removed for use without an electronic pump system.

#### **OVERFLOW**

This mechanism is designed to act as a discharge for the water when the cistern is full or when it is winterized.

#### SEDIMENT

Sediment and other pollutants that enter the tank will settle to the bottom.

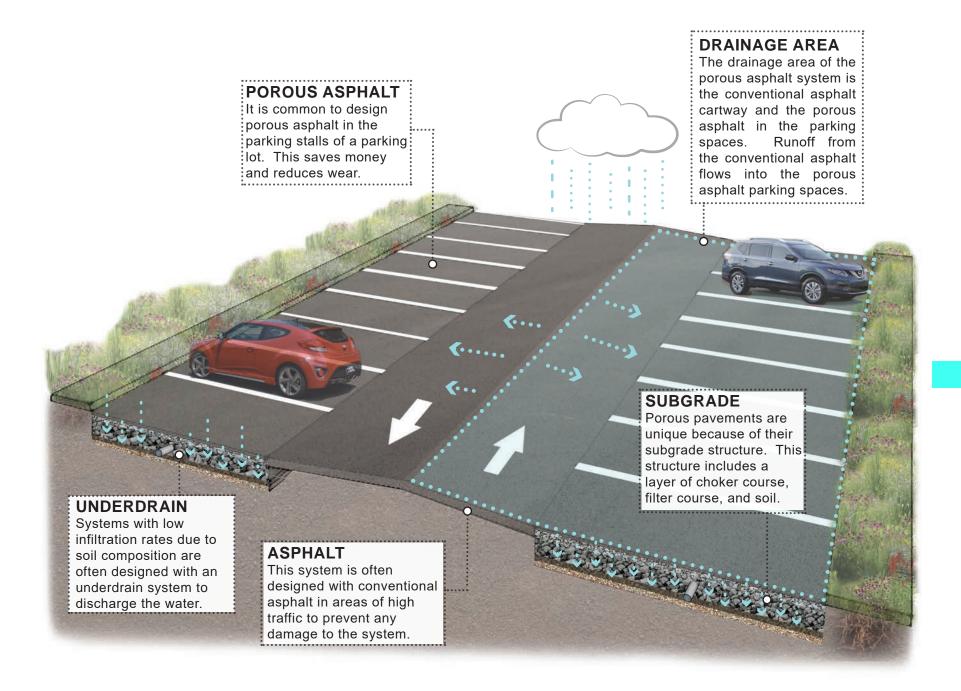
# **PERMEABLE PAVEMENTS**

These surfaces include pervious concrete, porous asphalt, interlocking concrete pavers, and grid pavers. Pervious concrete and porous asphalt are the most common of the permeable surfaces. They are similar to regular concrete and asphalt but without the fine materials. This allows water to quickly pass through the material into an underlying layered system of stone that holds the water, allowing it to infiltrate into the underlying uncompacted soil. They have an underlying stone layer to store stormwater runoff and allow it to slowly seep into the ground.

By installing an underdrain system, these systems can be used in areas where infiltration is limited. The permeable pavement system will still filter pollutants and provide storage but will not infiltrate the runoff.







# **DOWNSPOUT PLANTER BOXES**

Downspout planter boxes are wooden or concrete boxes with plants installed at the base of the downspout that provide an opportunity to beneficially reuse rooftop runoff. Although small, these systems have some capacity to store rooftop runoff during rainfall events and release it slowly back into the storm sewer system through an overflow.

Most often, downspout planter boxes are a reliable green infrastructure practice used to provide some rainfall storage and aesthetic value for property.





#### PLANTER BOXES The downspout planter **NATIVE PLANTS** box can be wooden or A downspout planter is concrete. However, all planted with a variety of boxes must be reinforced grasses, wildflowers, and to hold soil, stone, and woody plants that are the quantity of rainfall it adapted to the soil, preis designed to store. cipitation, climate, and other site conditions. **DOWNSPOUT** The downspout is the main source of water for the downspout planter. CONNECTION The system is designed to overflow into adjacent **SUBGRADE** boxes using a connecting The system is designed pipe that is sealed with to overflow using a perfosilicon. rated pipe located at the bottom of the downspout planter box. **OVERFLOW** The overflow is the point where water discharges from the downspout planter.

## **STORMWATER PLANTERS**

Stormwater planters are vegetated structures that are built into the sidewalk to intercept stormwater runoff from the roadway or sidewalk. Stormwater planters, like rain gardens, are a type of bioretention system. This means many of these planters are designed to allow the water to infiltrate into the ground. However, some are designed simply to filter the water and convey it back into the storm sewer system via an underdrain system.





#### **NATIVE PLANTS**

A stormwater planter is planted with a variety of grasses, wildflowers, and woody plants that are adapted to the soil, precipitation, climate, and other site conditions.

# CURB CUT

This curb cut and concrete flow pad are designed to help redirect stormwater runoff to the rain garden system and out of the storm drain.

### INLET

This is the area where stormwater enters. The inlet is often lined with stone to slow water flow and prevent erosion.

#### **CONCRETE WALL**

Concrete walls are installed to match the existing curb. These walls create the frame for the stormwater planter and continue to function as a curb.

#### **SUBGRADE**

Stormwater planter systems are unique because of their subgrade structure. This structure is layered with bioretention media, choker course, compact aggregate, and soil separation fabric.

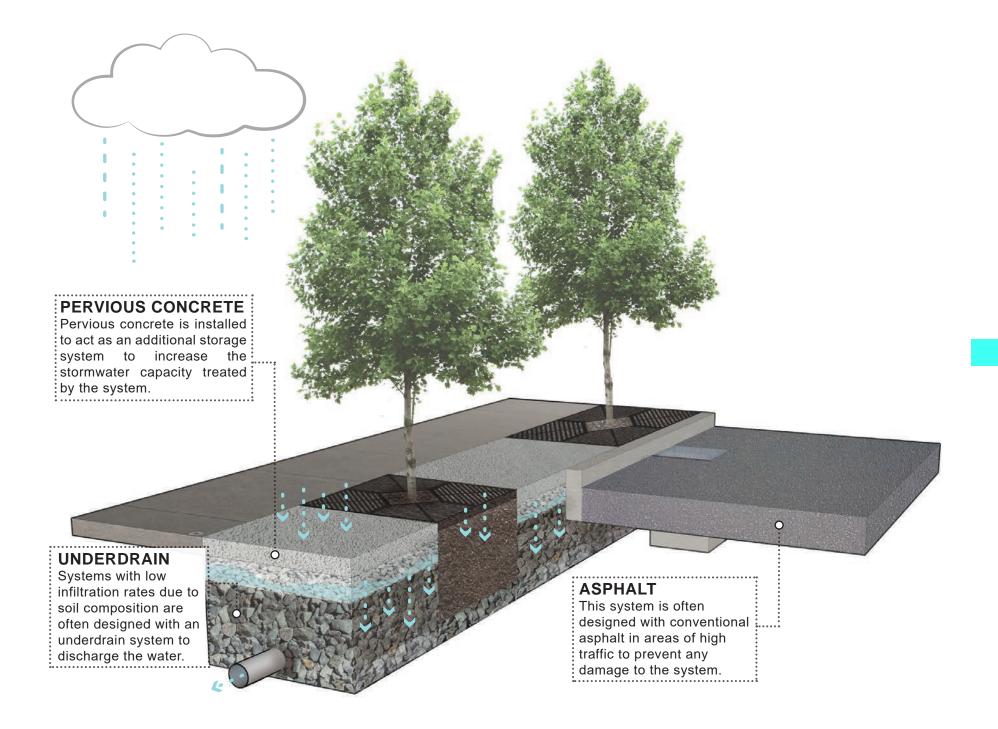
### TREE FILTER BOXES

Tree filter boxes can be pre-manufactured concrete boxes or enhanced tree pits that contain a special soil mix and are planted with a tree or shrub. They filter stormwater runoff but provide little storage capacity. They are typically designed to quickly filter stormwater and then discharge it to the local storm sewer system.

Often tree filter boxes are incorporated into streetscape systems that include an underlying stormwater system which connects several boxes (as shown on the next page). This is also coupled with pervious concrete to increase the storage capacity for rainwater into the system.















# **GREEN INFRASTRUCTURE IN WESTFIELD**

#### TABLE 1. AERIAL LOADING COEFFICIENTS

Land Cover	Total Phosphorus (lbs/acre/yr)	Total Nitrogen (lbs/acre/yr)	Total Suspended Solids (Ibs/acre/yr)
High, Medium Density Residential	1.4	15	140
Low Density, Rural Residential	0.6	5	100
Commercial	2.1	22	200
Industrial	1.5	16	200
Urban, Mixed Urban, Other Urban	1.0	10	120
Agriculture	1.3	10	300
Forest, Water, Wetlands	0.1	3	40
Barrenland/ Transitional Area	0.5	5	60



# **SITE SELECTION**& METHODOLOGY

A collection of sites has been identified in Westfield Township based on site visibility, feasibility, cost-effectiveness, and potential partnerships. The RCE Water Resources Program uses a "look here first" method to identify the most accessible and visible sites. These sites include: schools, churches, libraries, municipal buildings, public works, firehouses, post offices, social clubs such as the Elks or Moose lodge, and parks/recreational fields. These sites often have large amounts of impervious cover and typically are relatively easy to engage in implementing green infrastructure practices. Sites are selected based on their feasibility or the ability to get the project in the ground. This criteria is based on property ownership and ability to do maintenance. In addition, potential partnerships related to the site help make a project feasible.

Initially, aerial imagery was used to identify potential project sites that contain extensive impervious cover. Field visits were then conducted at each of these potential project sites to determine if a viable option exists to reduce impervious cover or to disconnect impervious surfaces from draining directly to the local waterway or storm sewer system. During the site visit, appropriate green infrastructure practices for the site were determined.

For each potential project site, specific aerial loading coefficients for commercial land use were used to determine the annual runoff loads for total phosphorus (TP), total nitrogen (TN), and total suspended solids (TSS) from impervious surfaces (Table 1). These are the same aerial loading coefficients that NJDEP uses to develop total maximum daily loads (TMDLs) for impaired waterways of the state. The percentage of impervious cover for each site was extracted from the 2015 NJDEP land use/land cover database.

For impervious areas, runoff volumes were determined for the water quality design storm (1.25 inches of rain over twohours) and for the annual rainfall total of 44 inches.

Preliminary soil assessments were conducted for each potential project site identified in Westfield using the United States Department of Agriculture Natural Resources Conservation Service Web Soil Survey, which utilizes regional and statewide soil data to predict soil types in an area.

For each potential project site, drainage areas were determined for each of the green infrastructure practices proposed at the site. These green infrastructure practices were designed to manage the 2-year design storm, enabling these practices to capture 95% of the annual rainfall. Runoff volumes were calculated for each proposed green infrastructure practice. The reduction in TSS loading was calculated for each drainage area for each proposed green infrastructure practice using the aerial loading coefficients in Table 1. The maximum volume reduction in stormwater runoff for each green infrastructure practice for a storm was determined by calculating the volume of runoff captured from the 2-year design storm. For each green infrastructure practice, peak discharge reduction potential was determined through hydrologic modeling in HydroCAD. For each green infrastructure practice, a cost estimate is provided. These costs are based upon the square footage of the green infrastructure practice and the real cost of green infrastructure practice implementation in New Jersey.

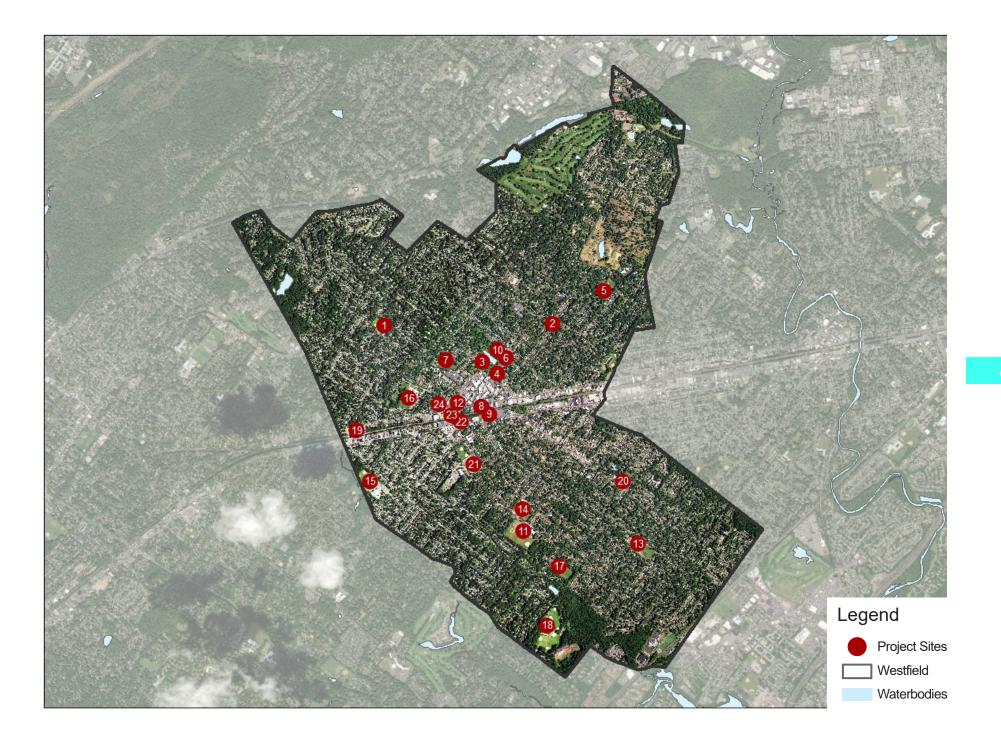




# **POTENTIAL PROJECT SITES**WITHIN STUDY AREA

Site	Name	Address	Page #
1	Franklin Elementary School	700 Prospect Street, Westfield, NJ 07090	40
2	202 Benson Place	202 Benson Place, Westfield, NJ 07090	42
3	Presbyterian Church in Westfield	140 Mountain Avenue, Westfield, NJ 07090	44
4	Saint Paul's Episcopal Church	414 East Broad Street, Westfield, NJ 07090	46
5	Washington Elementary School	900 Saint Mark's Avenue, Westfield, NJ 07090	48
6	Westfield Area YMCA	422 East Broad Street, Westfield, NJ 07090	50
7	Westfield Board of Education	302 Elm Street, Westfield, NJ 07090	52
8	Westfield Public Parking Lot #2 & #8	300 North Avenue West, Westfield, NJ 07090	54
9	Westfield Public Parking Lot #3	327 South Avenue West, Westfield, NJ 07090	56
10	Westfield Town Hall*	425 East Broad Street, Westfield, NJ 07090	58
11	Edison Intermediate School	800 Rahway Avenue, Westfield, NJ 07090	64
12	First United Methodist Church Westfield	1 East Broad Street, Westfield, NJ 07090	66
13	Jefferson Elementary School	1200 Boulevard, Westfield, NJ 07090	68
14	Lincoln School	728 Westfield Avenue, Westfield, NJ 07090	70
15	Memorial Park and Pool	713 Cumberland Street, Westfield, NJ 07090	72
16	Roosevelt Elementary School	301 Clark Street, Westfield, NJ 07090	74
17	Tamaques Elementary School	641 Willow Grove Road, Westfield, NJ 07090	76
18	Tamaques Park*	1101 Lamberts Mill Road, Westfield NJ 07090	78
19	Westfield Department of Public Works*	959 North Avenue West, Westfield, NJ 07090	82
20	Westfield Fire Station 2	1029 Central Avenue, Westfield, NJ 07090	86
21	Westfield High School	550 Dorian Road, Westfield, NJ 07090	88
22	Westfield South Avenue Plaza	517 South Avenue, Westfield, NJ 07090	90
23	Westfield WWI Memorial	501 North Avenue West, Westfield, NJ 07090	92
24	YMCA of Westfield Parking Lot	231 Clark Street, Westfield, NJ 07090	94

<sup>\*</sup> Contains a concept design







- bioretention system
- pervious pavement
- drainage area
- property line
- 2015 Aerial: NJOIT, OGIS







Two rain gardens can be installed to capture stormwater from the rooftop of the building, and one can be installed near the existing vegetable garden to capture runoff from the driveway. A section of blacktop on the playground area can be converted to porous pavement to capture runoff from the blacktop. A preliminary soil assessment suggests that more soil testing would be required before determining the soil's suitability for green infrastructure.

Impervious Cover			oads from Im over (lbs/yr)	•	Runoff Volume from Impervious Cover (Mgal)		
%	sq. ft.	TP	TN	TSS	For the 1.25" Water Quality Storm	For an Annual Rainfall of 44"	
44	94,107	4.5	47.5	432.1	0.073	2.58	

Recommended Infrastructure Practices	Recharge Potential (Mgal/yr)	TSS Removal Potential (lbs/yr)	Maximum Volume Reduction Potential (gal/storm)	Peak Discharge Reduction Potential (cu. ft./second)	Estimated Size ( sq. ft.)	Estimated Cost
Bioretention systems	0.053	9	16,149	0.61	850	\$4,250
Pervious pavement	0.172	29	12,620	0.47	1,100	\$27,500





- bioretention system
- drainage area
- **[**] property line
- ☐ 2015 Aerial: NJOIT, OGIS







A rain garden can be installed to capture stormwater from the roadway. A preliminary soil assessment suggests that more soil testing would be required before determining the soil's suitability for green infrastructure.

Impervious (	Cover	Existing Loads from Impervious Cover (lbs/yr)			Runoff Volume from Impervious Cover (Mgal)			
%	sq. ft.	TP	TN	TSS	For the 1.25" Water Quality Storm		lity For an Annual Rainfall of 44"	
42	2,747	0.1	0.1 1.4 12.6 0.002			0.08		
Recommended Infrastructure Practices	Recharge Potential (Mgal/yr)	TSS Removal Potential (lbs/yr)	Maximum Volume Reduction Potential (gal/storm)		Peak Discharge Reduction Potential (cu. ft./second)	Estim Size (		Estimated Cost
Bioretention system	0.172	29	12,	620	0.47 1,65		50	\$8,250





- bioretention system
- pervious pavement
- drainage area
- **[]** property line
- 2015 Aerial: NJOIT, OGIS

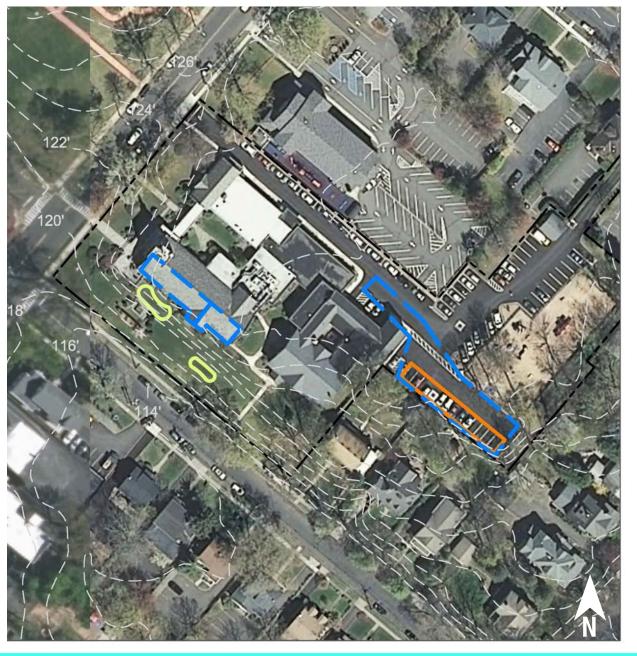






Two rain gardens can be installed in the front lawn of the building to capture stormwater from the rooftop of the building, and another can be installed to capture runoff at the main entrance. Additionally, pervious pavement can be installed in the parking spaces to capture runoff flowing down the pitched driveway area. A preliminary soil assessment suggests that more soil testing would be required before determining the soil's suitability for green infrastructure.

Impervious C	Cover	Existing Loads from Impervious Cover (lbs/yr)			Runoff Volume from Impervious Cover (Mgal)				
%	sq. ft.	TP	TN	TSS	For the 1.25" Water Q Storm	uality	ality For an Annua Rainfall of 44'		
61	118,601	5.7	59.9	544.5	0.092			3.25	
Recommended Infrastructure Practices	Recharge Potential (Mgal/yr)	TSS Removal Potential (lbs/yr)	Maximum Volume Reduction Potential (gal/storm)  Peak Discharge Reduction Potential (cu. ft./second)		Reduction Potential	Estim Size (		Estimated Cost	
Bioretention systems	0.168	28	12,350		0.46	1,615		\$8,075	
Pervious pavement	0.401	67	29.	440	1.11	2.7	50	\$68,750	





- bioretention system
- pervious pavement
- drainage area
- **[]** property line
  - ☐ 2015 Aerial: NJOIT, OGIS







2,720

Two rain gardens can be installed in the front lawn of the building to capture stormwater from the rooftop of the building. Additionally, pervious pavement can be installed in the parking spaces to capture runoff flowing down the pitched driveway area. A preliminary soil assessment suggests that more soil testing would be required before determining the soil's suitability for green infrastructure.

Impervious (	Cover	Existing Loads from Impervious Cover (lbs/yr)			Runoff Volume from Impervious Cover (Mgal)			
%	sq. ft.	TP	TN	TSS	For the 1.25" Water Quality Storm		For an Annual Rainfall of 44"	
69	81,399	3.9	41.1	1 373.7 0.063		2.23		
Recommended Infrastructure Practices	Recharge Potential (Mgal/yr)	TSS Removal Potential (lbs/yr)	Maximum Volume Reduction Potential (gal/storm)		Peak Discharge Reduction Potential (cu. ft./second)	Estim Size (		Estimated Cost
Bioretention systems	0.068	11	4,9	970	0.19	665		\$3,325

24,300

0.91

\$68,000

0.331

Pervious pavement

55





- bioretention system
- pervious pavement
- drainage area
- property line

2015 Aerial: NJOIT, OGIS








Three rain garden locations have been identified for capturing stormwater runoff from the building's rooftop as well as from the impervious asphalt surfaces. A preliminary soil assessment suggests that more soil testing would be required before determining the soil's suitability for green infrastructure.

Impervious C	Cover	Existing Loads from Impervious Cover (lbs/yr)			Runoff Volume from Impervious Cover (Mgal)			
%	sq. ft.	TP	TN	TSS	For the 1.25" Water Quality Storm		ality For an Annual Rainfall of 44"	
25	76,159	3.7 38.5 349.7 0.059			2.09			
Recommended Infrastructure Practices	Recharge Potential (Mgal/yr)	TSS Removal Potential (lbs/yr)	Maximum Volume Reduction Potential (gal/storm)		Peak Discharge Reduction Potential (cu. ft./second)	Estim Size (		Estimated Cost
Bioretention systems	0.208	35	15,	300	0.57 2,00		00	\$10,000





- bioretention system
- pervious pavement
- drainage area
- **C3** property line
- → 2015 Aerial: NJOIT, OGIS







455

1,780

One rain garden can be installed in the front lawn of the building to capture stormwater from the rooftop of the building. Additionally, pervious pavement can be installed in the parking spaces to capture runoff flowing down the pitched driveway area. A preliminary soil assessment suggests that more soil testing would be required before determining the soil's suitability for green infrastructure.

Impervious Cover		Existing Loads from Impervious Cover (lbs/yr)			Runoff Volume from Impervious Cover (Mgal)			
%	sq. ft.	TP	TN	TSS	For the 1.25" Water Quality Storm		For an Annual Rainfall of 44"	
70	30,421	1.5	15.4	139.7	0.024		0.83	
Recommended Infrastructure Practices	Recharge Potential (Mgal/yr)	TSS Removal Potential (lbs/yr)	Maximum Volume Reduction Potential (gal/storm)				nated sq. ft.)	Estimated Cost

3,480

19,060

0.13

0.72

\$2,275

\$44,500

0.047

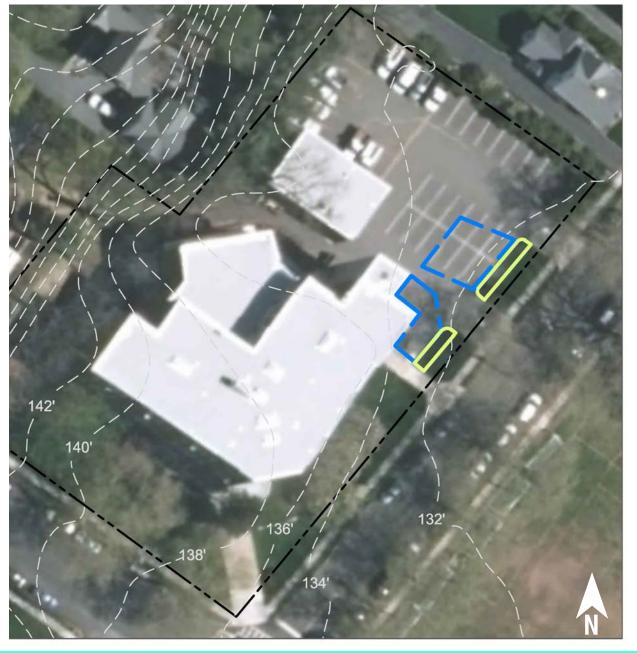
0.260

8

43

Bioretention system

Pervious pavement





- bioretention system
- drainage area
- **[]** property line
- 2015 Aerial: NJOIT, OGIS

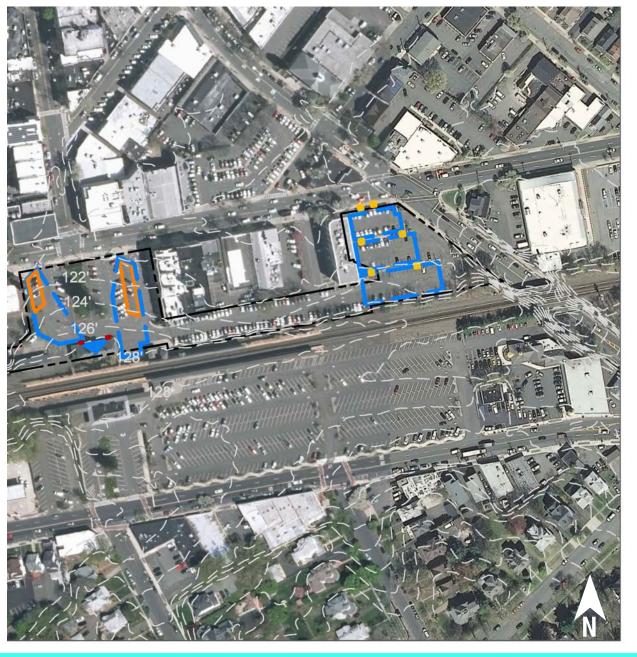


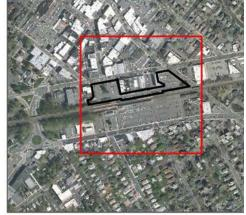




Two rain gardens can be installed in the front lawn of the building to capture stormwater from the parking lot. A preliminary soil assessment suggests that more soil testing would be required before determining the soil's suitability for green infrastructure.

Impervious (	Cover	Existing Loads from Impervious Cover (lbs/yr)			Runoff Volume from Impervious Cover (Mgal)			
%	sq. ft.	TP	TN	TSS	For the 1.25" Water Quality Storm		For an Annual Rainfall of 44"	
74	38,479	1.9 19.4 176.7 0.030			1.06			
Recommended Infrastructure Practices	Recharge Potential (Mgal/yr)	TSS Removal Potential (lbs/yr)	Maximum Volume Reduction Potential (gal/storm)		Peak Discharge Reduction Potential (cu. ft./second)	Estimated Size ( sq. ft.)		Estimated Cost
Bioretention systems	0.040	7	2,9	910	0.11 380		30	\$1,900





- planter boxes
- pervious pavement
- tree filter boxes
- drainage area
- **[]** property line
- 2015 Aerial: NJOIT, OGIS








Downspout planter boxes can be installed at the station building to capture and store stormwater runoff from the roof. Additionally, lot #2 can be outfitted with pervious pavement to aid in the infiltration and capture of stormwater runoff. Tree filter boxes can be installed in the islands of lot #8 to capture runoff from the lot. A preliminary soil assessment suggests that more soil testing would be required before determining the soil's suitability for green infrastructure.

Impervious Cover		_	oads from Im over (lbs/yr)	•	Runoff Volume from Impervious Cover (Mgal)		
%	sq. ft.	TP	TN	TSS	For the 1.25" Water Quality Storm	For an Annual Rainfall of 44"	
90	113,407	5.5	57.3	520.7	0.088	3.11	

Recommended Infrastructure Practices	Recharge Potential (Mgal/yr)	TSS Removal Potential (lbs/yr)	Maximum Volume Reduction Potential (gal/storm)	Peak Discharge Reduction Potential (cu. ft./second)	Estimated Size ( sq. ft.)	Estimated Cost
Planter boxes	n/a	9	n/a n/a		2 (boxes)	\$12,000
Pervious pavement 0.598		100	43,890	1.65	4,100	\$102,500
Tree filter boxes	n/a	85	n/a	n/a	6 (boxes)	\$60,000





- pervious pavement
- tree filter box
- drainage area
- **[]** property line
- 2015 Aerial: NJOIT, OGIS

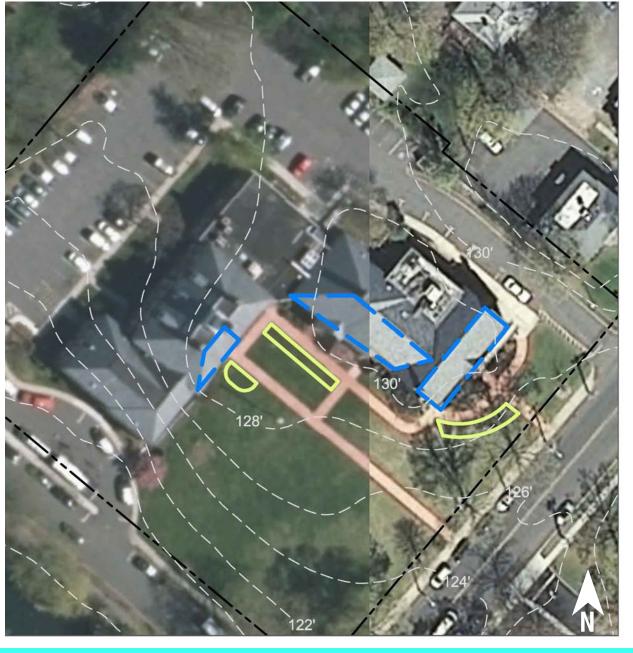






The lot can be outfitted with pervious pavement to aid in the infiltration and capture of stormwater runoff. A tree filter box can be installed on a parking lot island to capture runoff from parking lot. A preliminary soil assessment suggests that more soil testing would be required before determining the soil's suitability for green infrastructure.

Impervious (	Cover	Existing Loads from Impervious Cover (lbs/yr)			Runoff Volume from Impervious Cover (Mgal)			
%	sq. ft.	TP	TN	TSS	For the 1.25" Water Q Storm	uality	ality For an Annual Rainfall of 44"	
88	162,633	7.8	82.1	746.7	0.127		4.46	
Recommended Infrastructure Practices	Recharge Potential (Mgal/yr)	TSS Removal Potential (lbs/yr)			Estim Size ( s		Estimated Cost	
Pervious pavement	1.195	200	87,660		3.29	8,4	60	\$211,500
Tree filter box	n/a	21	n,	/a	n/a 1 (box		ox)	\$10,000





- bioretention system
- drainage area
- property line
- 2015 Aerial: NJOIT, OGIS







Five rain gardens can be installed in the turfgrass areas around the building to capture, treat, and infiltrate stormwater runoff from the roof of the building. A preliminary soil assessment suggests that more soil testing would be required before determining the soil's suitability for green infrastructure.

Impervious Cover		Existing Loads from Impervious Cover (lbs/yr)		Runoff Volume from Impervious Cover (Mgal)				
%	sq. ft.	TP	TN	TSS	For the 1.25" Water Quality Storm		For an Annual Rainfall of 44"	
63	65,551	3.2	33.1	301.0	0.051		1.80	
Recommended Infrastructure Practices	Recharge Potential (Mgal/yr)	TSS Removal Potential (lbs/yr)	Maximum Volume Reduction Potential (gal/storm)		Peak Discharge Reduction Potential (cu. ft./second)	Estim Size (		Estimated Cost
Bioretention systems	0.150	25	11,010		0.41	1,440		\$7,200

## **CURRENT CONDITION**



## **CONCEPT DESIGN**

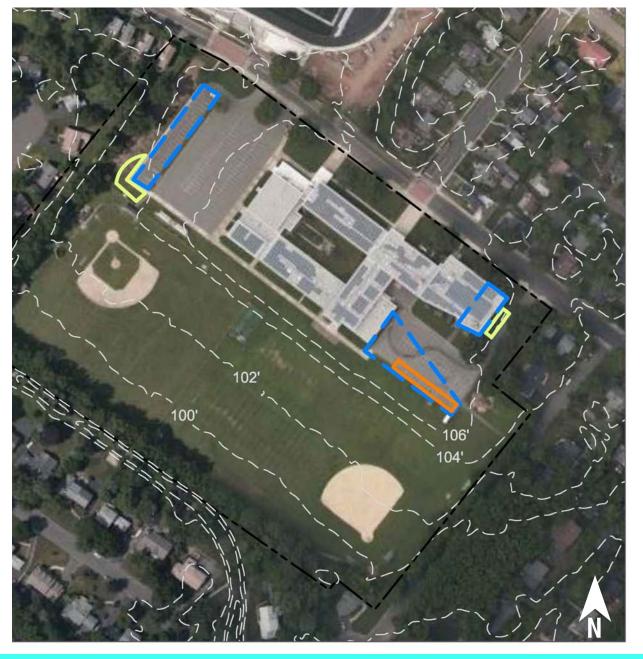


## **CURRENT CONDITION**



### **CONCEPT DESIGN**







- bioretention system
- pervious pavement
- drainage area
- property line
- 2015 Aerial: NJOIT, OGIS








Rain gardens can be installed adjacent to both the parking lot and building to capture stormwater runoff from those two locations, respectively. Pervious pavement can be installed in the new parking section as outlined in the recommendations in order to capture stormwater. A preliminary soil assessment suggests that more soil testing would be required before determining the soil's suitability for

Impervious Cover		Existing Loads from Impervious Cover (lbs/yr)			Runoff Volume from Impervious Cover (Mgal)					
%	sq. ft.	TP	TN	TSS	For the 1.25" Water Q Storm	, I		an Annual nfall of 44"		
46	361,266	17.4	182.5	1,658.7	0.281			9.91		9.91
Recommended Infrastructure Practices	Recharge Potential (Mgal/yr)	TSS Removal Potential (lbs/yr)		n Volume n Potential storm)	Peak Discharge Reduction Potential (cu. ft./second)	Estim Size (		Estimated Cost		
Bioretention systems	0.338	57	24,820		0.93	3,245		\$16,225		
Pervious pavement	0.380	64	27,	880	1.05	2,7	50	\$68,750		





- bioretention system
- pervious pavement
- drainage area
- property line

2015 Aerial: NJOIT, OGIS









Rain gardens can be installed adjacent to the building to capture stormwater runoff from rooftop. A preliminary soil assessment suggests that more soil testing would be required before determining the soil's suitability for green infrastructure.

Impervious Cover		Existing Loads from Impervious Cover (lbs/yr)		Runoff Volume from Impervious Cover (Mgal)					
%	sq. ft.	TP	TN	TSS	· , , , , , , , , , , , , , , , , , , ,		an Annual nfall of 44"		
90	85,831	4.1	43.3	394.1	0.067			2.35	
Recommended Infrastructure Practices	Recharge Potential (Mgal/yr)	TSS Removal Potential (lbs/yr)	Reduction	n Volume n Potential storm)	Peak Discharge Reduction Potential (cu. ft./second)	Estim Size (		Estimated Cost	
Bioretention systems	0.087	15	6,390		0.24	835		\$4,175	





- bioretention system
- rainwater harvesting
- drainage area
- **[]** property line
  - 2015 Aerial: NJOIT, OGIS



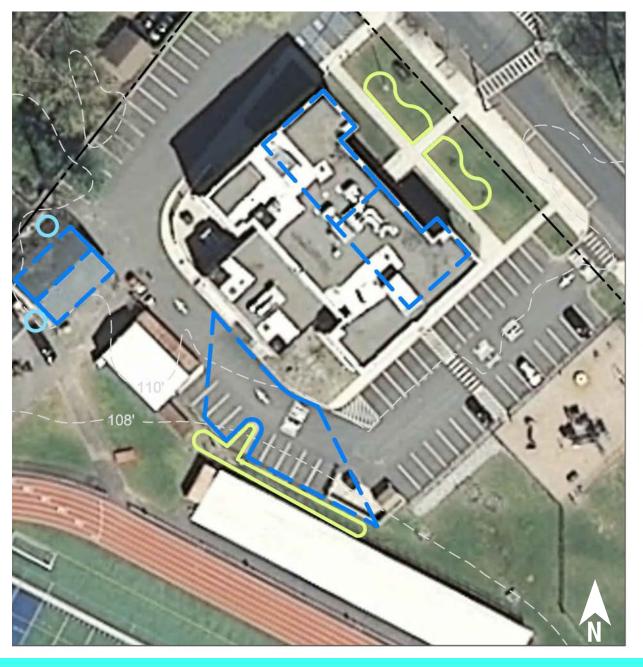




Three rain garden locations have been identified which can allow for the capture and infiltration of stormwater runoff from the rooftop of the school building. Additionally, a cistern can be installed to capture and repurpose water from the rooftop for use in the school's garden. A preliminary soil assessment suggests that more soil testing would be required before determining the soil's suitability for green infrastructure.

Impervious Cover		Existing Loads from Impervious Cover (lbs/yr)			Runoff Volume from Impervious Cover (Mgal)		
%	sq. ft.	TP	TN	TSS	For the 1.25" Water Quality Storm	For an Annual Rainfall of 44"	
37	126,127	6.1	63.7	579.1	0.098	3.46	

Recommended Infrastructure Practices	Recharge Potential (Mgal/yr)	TSS Removal Potential (lbs/yr)	Maximum Volume Reduction Potential (gal/storm)	Peak Discharge Reduction Potential (cu. ft./second)	Estimated Size ( sq. ft.)	Estimated Cost
Bioretention systems	0.138	23	10,140	0.38	1,325	\$6,625
Rainwater harvesting	0.017	3	500	0.02	500 (gal)	\$1,000





- bioretention system
- rainwater harvesting
- drainage area
- **[]** property line
- 2015 Aerial: NJOIT, OGIS



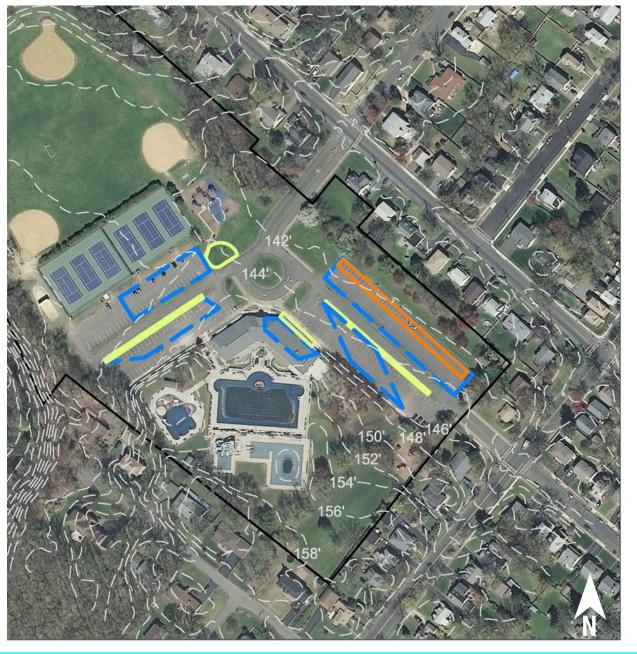




Two rain gardens can be installed at the entrance of the building to capture, treat, and infiltrate stormwater runoff from the rooftop. Another rain garden can be installed adjacent to parking spaces to capture runoff from the parking lot. Two cisterns can be installed on the facilities building to capture stormwater runoff from the roof, which can then be reused for non-potable purposes. A preliminary soil assessment suggests that more soil testing would be required before determining the soil's suitability for green infrastructure.

Impervious Cover		Existing Loads from Impervious Cover (lbs/yr)			Runoff Volume from Impervious Cover (Mgal)		
%	sq. ft.	TP	TN	TSS	For the 1.25" Water Quality Storm	For an Annual Rainfall of 44"	
64	255,553	12.3	129.1	1,173	0.199	7.01	

Recommended Infrastructure Practices	Recharge Potential (Mgal/yr)	TSS Removal Potential (lbs/yr)	Maximum Volume Reduction Potential (gal/storm)	Peak Discharge Reduction Potential (cu. ft./second)	Estimated Size ( sq. ft.)	Estimated Cost
Bioretention systems	0.188	31	13,760	0.52	1,800	\$9,000
Rainwater harvesting	0.033	6	1,000	0.04	1,000 (gal)	\$2,000





- bioretention system
- pervious pavement
- drainage area
- **[**] property line
- 2015 Aerial: NJOIT, OGIS







6,270

Large rain gardens can be installed in the turfgrass island dividers of the parking lots. A smaller rain garden can be installed adjacent to the building to manage stormwater runoff from the rooftop. Additionally, pervious pavement can be installed in a section of parking spaces to capture the remaining stormwater runoff from the surrounding asphalt. A preliminary soil assessment suggests that more soil testing would be required before determining the soil's suitability for green infrastructure.

Impervious (	Cover	Existing Loads from Impervious Cover (lbs/yr)			Runoff Volume from Impervious Cover (Mgal)			
%	sq. ft.	TP	TP TN TSS For the 1.25" Water Quality Storm				For an Annual Rainfall of 44"	
32	279,284	13.5 141.1 1,282.3		0.218		7.66		
Recommended Infrastructure Practices	Recharge Potential (Mgal/yr)	TSS Removal Potential (lbs/yr)	Maximum Volume Reduction Potential (gal/storm)		Peak Discharge Reduction Potential (cu. ft./second)	Estimated Size ( sq. ft.)		Estimated Cost
Bioretention systems	0.711	119	· · · · · · · · · · · · · · · · · · ·		1.96	6,8	20	\$34,100

39,760

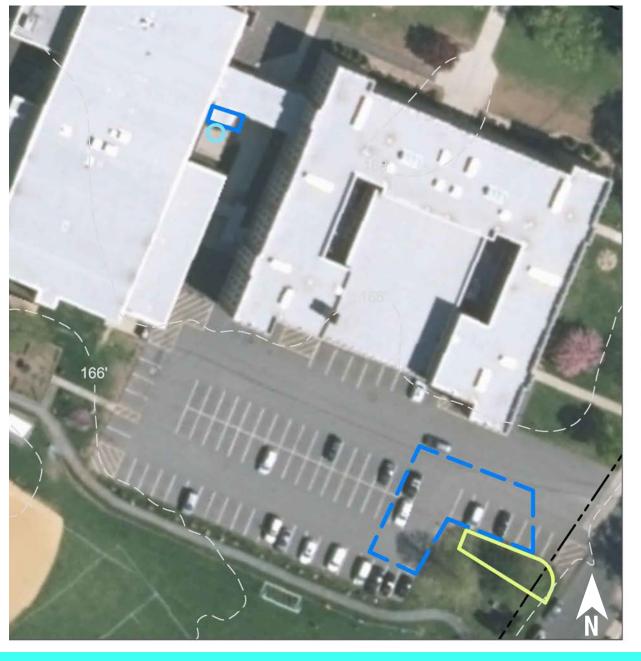
1.49

\$156,750

Pervious pavement

0.542

91





- bioretention system
- rainwater harvesting
- drainage area
- property line
- 2015 Aerial: NJOIT, OGIS

0' 50' 100'







A rain garden can be installed at the southern end of the parking lot to capture, treat, and infiltrate stormwater runoff from the parking lot. A rain barrel can be installed at the central entrance to the building to capture and reuse stormwater runoff from the roof. They will accumulate stormwater from the parking lot and building downspouts, respectively. A preliminary soil assessment suggests that more soil testing would be required before determining the soil's suitability for green infrastructure.

Impervious (	Cover	Existing Loads from Impervious Cover (lbs/yr)			Runoff Volume from Impervious Cover (Mgal)		
%	sq. ft.	TP	TN	TSS	For the 1.25" Water Quality  Storm  For an Ann Rainfall of		
38	154,312	7.4	77.9	708.5	0.120 4.23		

Recommended Infrastructure Practices	Recharge Potential (Mgal/yr)	TSS Removal Potential (lbs/yr)	Maximum Volume Reduction Potential (gal/storm)	Peak Discharge Reduction Potential (cu. ft./second)	Estimated Size ( sq. ft.)	Estimated Cost
Bioretention system	0.113	19	8,260	0.31	1,080	\$5,400
Rainwater harvesting	0.005	1	100	0.00	100 (gal)	\$200





- bioretention system
- pervious pavement
- drainage area
- **[]** property line
- 2015 Aerial: NJOIT, OGIS

0' 50' 100'

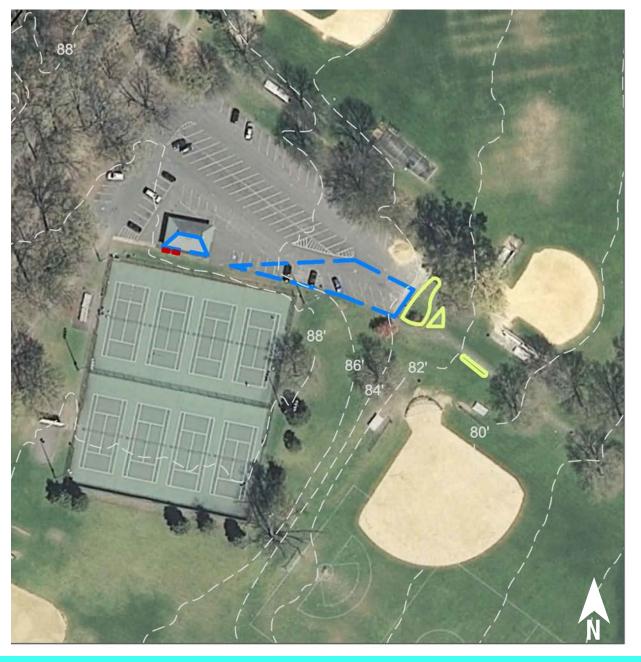






Two rain gardens can be installed southeast and southwest of the building to capture stormwater runoff from the back parking lots adjacent to the building. A section of parking spaces can be converted to porous pavement to capture runoff from the front parking lot. A preliminary soil assessment suggests that more soil testing would be required before determining the soil's suitability for green infrastructure.

Impervious (	Cover	Existing Loads from Impervious Cover (lbs/yr)			Runoff Volume from Impervious Cover (Mgal)					
%	sq. ft.	TP	TN	TSS	For the 1.25" Water Quality Storm			an Annual nfall of 44"		
23	89,029	4.3	45.0	408.8	0.069	.069		2.44		2.44
Recommended Infrastructure Practices	Recharge Potential (Mgal/yr)	TSS Removal Potential (lbs/yr)	oval Reduction Potential Reduction Po		Peak Discharge Reduction Potential (cu. ft./second)	Estim Size ( s		Estimated Cost		
Bioretention systems	0.164	27	27 12,040		0.45	1,575		\$7,875		
Pervious pavement	0.086	14	14 6,310 0.24		1,1	00	\$27,500			





- bioretention system
- planter boxes
- drainage area
- property line
- 2015 Aerial: NJOIT, OGIS

0' 50' 100'








A system of connected rain gardens can be installed to capture stormwater runoff from east of the parking lot and to provide visual interest along the walkway. Downspout planter boxes can be installed along the building to capture and reuse rooftop runoff. A preliminary soil assessment suggests that more soil testing would be required before determining the soil's suitability for green infrastructure.

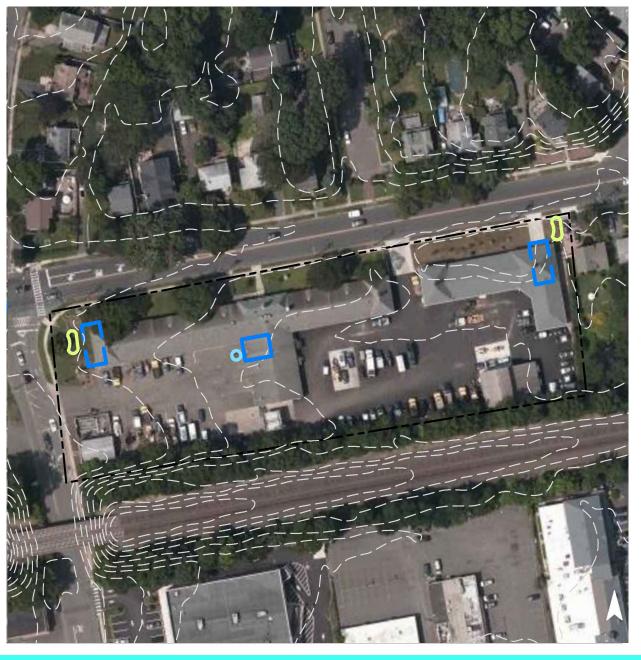
Impervious 0	Cover		oads from Im over (lbs/yr)	•	Runoff Volume from Impervious C		ous Cov	er (Mgal)
%	sq. ft.	TP	TN	TSS	For the 1.25" Water Quality Storm			an Annual nfall of 44"
13	304,595	14.7	153.8	1,398.5	0.237		8.35	
Recommended Infrastructure Practices	Recharge Potential (Mgal/yr)	TSS Removal Potential (lbs/yr)	Reduction	n Volume n Potential storm)	Peak Discharge Reduction Potential (cu. ft./second)	Estim Size ( s		Estimated Cost
Bioretention systems	0.133	22	9,7	790	0.37	1,280		\$6,400
Planter boxes	n/a	9	n,	/a	n/a	2 (boxes)		\$12,000

# **CURRENT CONDITION**



# **CONCEPT DESIGN**







- bioretention system
- rainwater harvesting
- drainage area
- **[]** property line
- 2015 Aerial: NJOIT, OGIS







Rain gardens can be installed at each end of the building to capture stormwater runoff from the rooftop. A cistern can be installed in the back to capture and reuse rooftop runoff for non-potable purposes, such as washing vehicles. A preliminary soil assessment suggests that more soil testing would be required before determining the soil's suitability for green infrastructure.

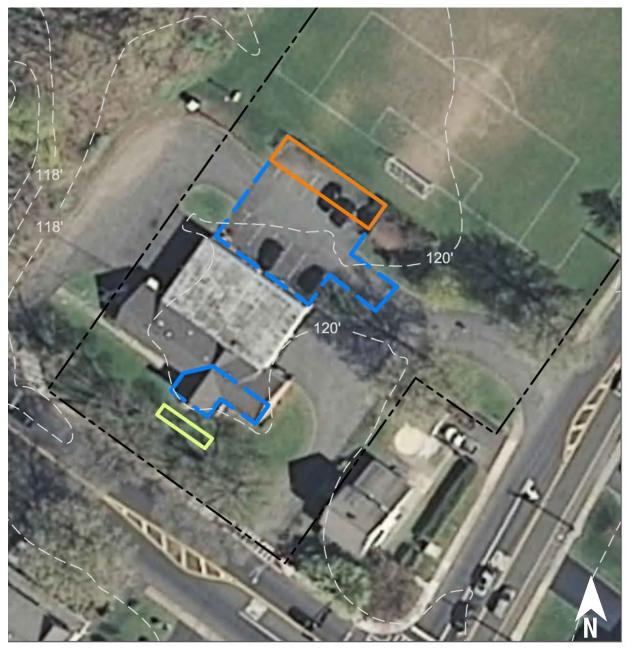
Impervious (	Cover	Existing Loads from Impervious Cover (lbs/yr)			Runoff Volume from Impervious Cover (Mgal)			
%	sq. ft.	TP	TN	TSS	For the 1.25" Water Quality Storm			an Annual nfall of 44"
70	80,603	3.9	40.7	370.1	0.063		2.21	
Recommended Infrastructure Practices	Recharge Potential (Mgal/yr)	TSS Removal Potential (lbs/yr)	Reduction	n Volume n Potential storm)	Peak Discharge Reduction Potential (cu. ft./second)	Estim Size (		Estimated Cost
Bioretention systems	0.047	8	8 3,440 0.13		0.13	45	50	\$2,250
Rainwater harvesting	0.019	3 560 0.02		560	(gal)	\$1,120		

## **CURRENT CONDITION**



## **CONCEPT DESIGN**







- bioretention system
- pervious pavement
- drainage area
- **[]** property line
- 2015 Aerial: NJOIT, OGIS

0' 50' 100'



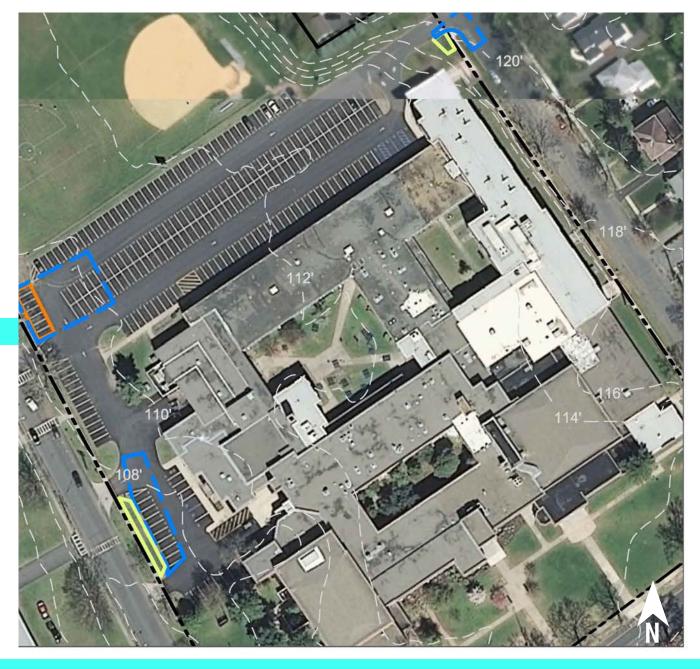




A rain garden can be installed along the building to capture stormwater runoff from the building's rooftop. Additionally pervious pavement can be installed in the parking lot to aid in stormwater capture and infiltration from the adjacent parking lot. A preliminary soil assessment suggests that more soil testing would be required before determining the soil's suitability for green infrastructure.

Impervious (	Cover	Existing Loads from Impervious Cover (lbs/yr)			Runoff Volume from Impervious Cover (Mgal)			
%	sq. ft.	TP	TN	TSS	For the 1.25" Water Qu Storm	, I		
23	30,425	1.5	15.4	139.7	0.024	0.83		
Decemberded	Dooborgo	TSS	Maxima	o Valuro o	Dook Diocherse			

Recommended Infrastructure Practices	Recharge Potential (Mgal/yr)	TSS Removal Potential (lbs/yr)	Maximum Volume Reduction Potential (gal/storm)	Peak Discharge Reduction Potential (cu. ft./second)	Estimated Size ( sq. ft.)	Estimated Cost
Bioretention system	0.020	3	1,440	0.05	190	\$950
Pervious pavement	0.116	19	8,530	0.32	800	\$20,000





- bioretention system
- pervious pavement
- 🚺 drainage area
- **]** property line
- 2015 Aerial: NJOIT, OGIS

0' 50' 100'

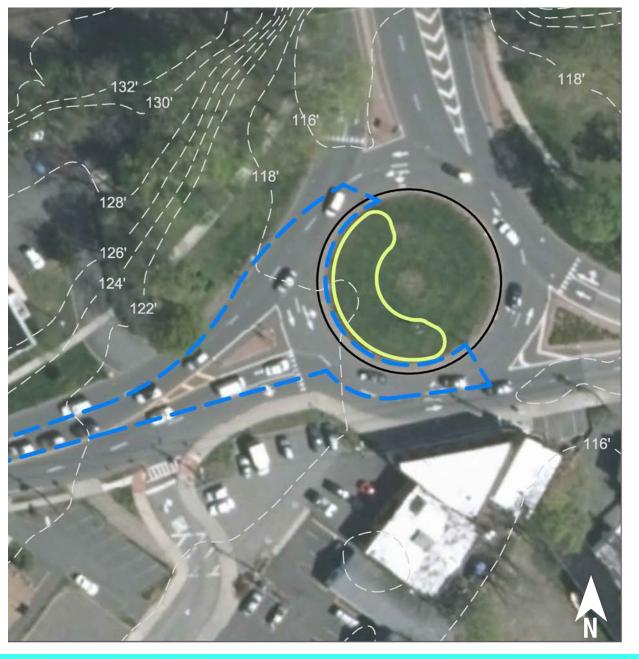






A rain garden can be installed on the island adjacent to the south of the parking lot to capture, treat, and infiltrate stormwater runoff from the lot. Additionally, pervious pavement can be installed in parking spaces to capture and infiltrate parking lot runoff. A preliminary soil assessment suggests that more soil testing would be required before determining the soil's suitability for green infrastructure.

Impervious (	Cover	Existing Loads from Impervious Cover (lbs/yr)			Runoff Volume from Impervious Cover (Mgal)			
%	sq. ft.	TP	TN	TSS	For the 1.25" Water Q Storm	uality	ality For an Annua Rainfall of 44"	
55	297,650	14.3	150.3	1,366.6	0.232	8		8.16
Recommended Infrastructure Practices	Recharge Potential (Mgal/yr)	TSS Removal Potential (lbs/yr)	Reduction	n Volume n Potential storm)	Peak Discharge Reduction Potential (cu. ft./second)	Estimat Size ( sq		Estimated Cost
Bioretention system	0.100	17	17 7,300 0.27		0.27	95	55	\$4,775
Pervious pavement	0.146	24 10,700 0.40		1,0	00	\$25,000		





- bioretention system
- drainage area
- **[]** property line
- 2015 Aerial: NJOIT, OGIS









A rain garden can be installed in the center of the plaza to capture stormwater runoff from the streets. A preliminary soil assessment suggests that more soil testing would be required before determining the soil's suitability for green infrastructure.

Impervious (	Cover	_	oads from Im over (lbs/yr)	•	Runoff Volume from Impervious Cover (Mgal)			
%	sq. ft.	TP	TN	For the 1.25" Water Quality Storm		For an Annual Rainfall of 44"		
87	8,968	0.4 4.5 41.2		0.007			0.25	
Recommended Infrastructure Practices	Recharge Potential (Mgal/yr)	TSS Removal Potential (lbs/yr)	Maximum Volume Reduction Potential (gal/storm)		Peak Discharge Reduction Potential (cu. ft./second)	Estim Size (		Estimated Cost
Bioretention system	0.316	53	23,	170	0.87	3,0	30	\$15,150





- bioretention system
- drainage area
- **[]** property line
- 2015 Aerial: NJOIT, OGIS







Two rain gardens can be installed on the island to capture stormwater runoff from the street. A preliminary soil assessment suggests that more soil testing would be required before determining the soil's suitability for green infrastructure.

Impervious (	Cover	_	pads from Im over (lbs/yr)	•	Runoff Volume from Impervious Cover (Mgal)			
%	sq. ft.	TP TN TSS			For the 1.25" Water Quality Storm		For an Annua Rainfall of 44'	
91	6,306	0.3 3.2 29.0		0.005		0.17		
Recommended Infrastructure Practices	Recharge Potential (Mgal/yr)	TSS Removal Potential (lbs/yr)	Maximum Volume Reduction Potential (gal/storm)		Peak Discharge Reduction Potential (cu. ft./second)	Estim Size (		Estimated Cost
Bioretention systems	0.124	21	9,1	00	0.34	1,1	90	\$5,950





- pervious pavement
- drainage area
- **[]** property line
- 2015 Aerial: NJOIT, OGIS







A section of pervious pavement can be installed in the parking lot to capture and infiltrate stormwater runoff from the parking lot. A preliminary soil assessment suggests that more soil testing would be required before determining the soil's suitability for green infrastructure.

Impervious (	Cover	Existing Loads from Impervious Cover (lbs/yr)			Runoff Volume from Impervious Cover (Mgal)			
%	sq. ft.	TP TN TSS			For the 1.25" Water Quality Storm		For an Annual Rainfall of 44"	
91	28,937	1.4 14.6 132.9		0.023		0.79		
Recommended Infrastructure Practices	Recharge Potential (Mgal/yr)	TSS Removal Potential (lbs/yr)	Maximum Volume Reduction Potential (gal/storm)		Peak Discharge Reduction Potential (cu. ft./second)	Estim Size ( :		Estimated Cost
Pervious pavement	0.464	78 34,050			1.28	3,1	80	\$79,500









# APPENDIX A: COMMUNITY ENGAGEMENT & EDUCATION

## **BUILD A RAIN BARREL WORKSHOP**







With the *Build a Rain Barrel* workshop, community members participate in a short presentation on stormwater management and water conservation and then learn how to build their own rain barrel. Workshop participants work with trained experts to convert 55 gallon plastic food-grade drums into rain barrels. They are able to take an active role in recycling rainwater by installing a rain barrel at their house! Harvesting rainwater has many benefits including saving water, saving money, and preventing basement flooding. By collecting rainwater, homeowners are helping to reduce flooding and pollution in local waterways. When rainwater flows across hard surfaces like rooftops, driveways, roadways, parking lots, and compacted lawns, it carries pollution to our local waterways. Harvesting the rainwater in a rain barrel is just one of the ways homeowners can reduce the amount of rainwater draining from their property and help reduce neighborhood flooding problems.

## STORMWATER MANAGEMENT IN YOUR SCHOOLYARD







The Stormwater Management in Your Schoolyard program provides educational lectures, hands-on activities, and community-level outreach for students on the topics of water quality issues and stormwater management practices such as rain gardens and rain barrels. Program objectives include the exploration of various aspects of the natural environment on school grounds, the detailed documentation of findings related to these explorations, and the communication of these findings to the school community. As part of this program, several New Jersey State Core Curriculum Content Standards for science (5.1, 5.3, and 5.4), 21st-century life and careers (9.1, 9.3, and 9.4), and social studies (6.3) are addressed. Every school is unique in its need for stormwater management, so each school's Stormwater Management in Your Schoolyard program can be delivered in a variety of ways. This program can be tailored for grades K-8 or 9-12 and can be offered to meet a variety of schedules.









# APPENDIX B: MAINTENANCE PROCEDURES

MAINTAINING WESTFIELD'S GREEN INFRASTRUCTURE SYSTEMS

1 Rain Garden
Stormwater Planter
Tree Filter Box

2 Rain Barrel Cistern

Porous Asphalt
Underground Detention



## RAIN GARDEN / STORMWATER PLANTER / TREE FILTER BOX

### Weekly

- Water
- Weed
- Inspect for invasive plants, plant health, excessive sediment, and movement of sediment within the rain garden
- Observe the rain garden during rain events and note any successes (Example of success: stormwater runoff picks up oil and grease from the parking lot, flows through a curb cut, and into a rain garden; the rain garden traps the nonpoint source pollutants before they reach the nearby waterway)

## Annually

- Mulch in the spring to retain a 3-inch mulch layer in the garden
- Prune during dormant season to improve plant health
- Remove sediment
- Plant
- Test the soil (every 3 years)
- · Harvest plants to use in other parts of the landscape
- Clean debris from gutters connected to rain garden
- Replace materials (such as river rock and landscape fabric) where needed









#### RAIN BARREL

- Keep screen on top and a garden hose attached to the overflow to prevent mosquitoes; change screen every two years
- Remove debris from screen after storms
- Disconnect the barrel in winter; store inside or outside with a cover
- Clean out with long brush and water/dilute bleach solution (~3%)



### **CISTERN**

- In the fall prepare your cistern for the winter by diverting flow so no water can enter and freeze within the barrel
- Weekly check: Check for leaks, clogs and other obstructions, holes and vent openings where animals, insects, and rodents may enter; repair leaks with sealant; drain the first flush diverter/ roof washer after every rainfall event
- Monthly check: Check roof and roof catchments to make sure no debris is entering the gutter and downspout directed into the cistern; keep the roof, gutters, and leader inlets clear of leaves; inspect the first flush filter and all of its attachments and make any necessary replacements; inspect cistern cover, screen, overflow pipe, sediment trap and other accessories and make any necessary replacements

#### POROUS ASPHALT

- Materials cost is ~20-25% more than traditional asphalt
- Long-term maintenance is required by routine quarterly vacuum sweeping
- Sweeping cost may be off-set by reduced deicing costs
- Asphalt repairs can be made with standard asphalt not to exceed 10% of surface area
- Concrete repairs can be made with standard concrete not to exceed 10% of the surface area



- Periodic inspections of the inlet and outlet areas to ensure correct operation of system
- Clean materials trapped on grates protecting catch basins and inlet area monthly
- Primary maintenance concerns are removal of floatables that become trapped and removal of accumulating sediments within the system; this should be done at least on an annual basis
- Proprietary traps and filters associated with stormwater storage units should be maintained as recommended by the manufacturer
- Any structural repairs required to inlet and outlet areas should be addressed in a timely manner on an as needed basis
- Local authorities may require annual inspection or require that they carry out inspections and maintenance





